AUSTRALIAN MUSEUM SCIENTIFIC PUBLICATIONS

Fullagar, Richard, 2011. Changing perspectives in Australian archaeology, part VIII. Burins, bones and base camps: a re-analysis of Aire Shelter 2, Glenaire, southern Victoria. *Technical Reports of the Australian Museum, Online* 23(8): 103–131.

doi:10.3853/j.1835-4211.23.2011.1573

ISSN 1835-4211 (online)

Published online by the Australian Museum, Sydney

nature culture discover

Australian Museum science is freely accessible online at http://publications.australianmuseum.net.au 6 College Street, Sydney NSW 2010, Australia



Changing Perspectives in Australian Archaeology

edited by

Jim Specht and Robin Torrence



Papers in Honour of Val Attenbrow

Technical Reports of the Australian Museum, Online 23 (2011)

ISSN 1835-4211



Changing Perspectives in Australian Archaeology

edited by

Jim Specht and Robin Torrence

	Specnt & Torrence	Preface
I	White	Regional archaeology in Australia 3
II	Sullivan, Hughes & Barham	Abydos Plains—equivocal archaeology 7
III	Irish	Hidden in plain view
IV	Douglass & Holdaway	Quantifying cortex proportions 45
V	Frankel & Stern	Stone artefact production and use 59
VI	Hiscock	Point production at Jimede 2 73
VII	Robertson	Backed artefacts Lapstone Creek rock-shelter 83
VIII	Fullagar	Aire Shelter 2
IX	Ross & Tomkins	Fishing for data
X	Asmussen	Ethnobotany of Aboriginal processing methods 147
XI	Taçon, Brennan & Lamilami	Rare and curious thylacine depictions 165

nature culture discover

Australian Museum science is freely accessible online at www.australianmuseum.net.au/journalfinder 6 College Street, Sydney NSW 2010, Australia



Changing Perspectives in Australian Archaeology, Part VIII

Burins, Bones and Base Camps: A Re-analysis of Aire Shelter 2, Glenaire, Southern Victoria

RICHARD FULLAGAR

Director, Scarp Archaeology and Honorary Principal Fellow, University of Wollongong and Research Associate, Australian Museum, 6 College Street, Sydney NSW 2010, Australia richard.fullagar@scarp.com.au · fullagar@uow.edu.au

ABSTRACT. Archaeological studies often conclude that some sites are neatly identifiable as base camps, stopovers or tool specific locales. Task reconstruction and interpretation of on-site activities affect our understanding of mobility patterns and subsistence and our ability to distinguish reconfigured land-use and population change. A re-analysis of Aire Shelter 2 is presented here to consider the potential of usewear and residue studies for evaluating site function, in the context of coastal wetlands in southwestern Victoria. Traces of use were found on 242 stone artefacts. Identified tools include finely retouched flint scrapers and snapped flakes with burin edges associated with graving bone. The usewear and faunal analyses indicate an atypical prehistoric assemblage that implies an alternative site function to that originally proposed. Rather than a base camp, the site is an infrequently used locale associated with hunting and the manufacture of bone points. Although theoretical reconstructions of land use suggest population contraction into winter base camps situated around coastal wetlands, there is no compelling evidence that such a site has been found at Aire Shelter 2, although nearby dune shell midden sites are likely candidates.

FULLAGAR, RICHARD, 2011. Changing perspectives in Australian archaeology, part VIII. Burins, bones and base camps: a re-analysis of Aire Shelter 2, Glenaire, southern Victoria. *Technical Reports of the Australian Museum, Online* 23(8): 103–131.

Understanding site function is critical for interpreting land-use and Aboriginal settlement history. However, archaeological studies often create a false impression that some sites are neatly identifiable as base camps, stopovers, activity locations, transit camps or other tool specific locales. Attenbrow (2004: 219ff) was aware of this problem, especially when trying to identify residential bases, mobility and settlement patterns for the Mangrove Creek catchment. Scarcely one base camp could be identified, making interpretations of settlement and logistical mobility potentially problematic. How sites are classified affects our understanding of mobility patterns and subsistence and our

ability to distinguish patterns of reconfigured land-use from the effects of population change. The site of Aire Shelter 2 provides an informative case study in which stone tool form and the nature of site function were dramatically reevaluated after usewear and residue analysis. The site was one of the first excavated in the state of Victoria and the stone technology was commonly thought to be typical of later Australian prehistory. In particular, retouched flakes were thought to be exceedingly rare and the stone assemblage was regarded as amorphous, lacking distinctive tool forms.

About 2 km from the coast near the mouth of the Aire River, Cape Otway, southern Victoria (Fig. 1), Mulvaney

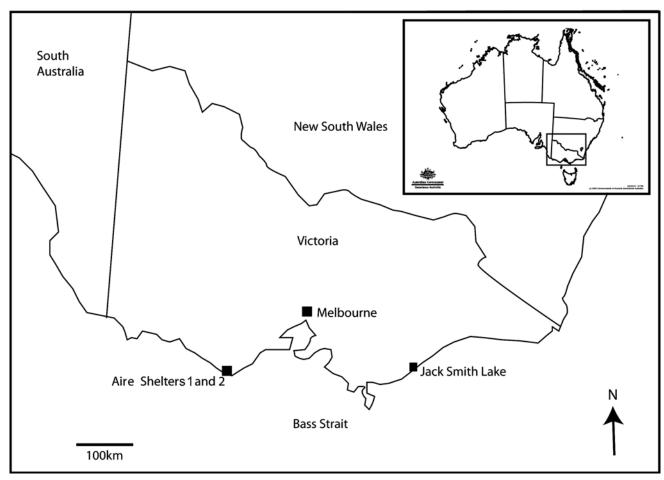


Figure 1. Location of Aire Shelters 1 and 2 in coastal Victoria, Australia.

(1962) excavated two rock shelters (Aire Shelter 1 and Aire Shelter 2), which overlook wetlands to the north. Richards (1998) notes there is no ethnography of Aboriginal people in Otway region, which lies within boundaries of the Gadubanud ("King Parrot") language or dialect (Clark, 1980: 185–192). Aire Shelter 2 revealed a relatively rich assemblage. The stone technology was characterized as typically unsophisticated compared with earlier time periods of Australian prehistory. For the first time in Victoria, controlled archaeological excavation provided a suite of faunal and stone material with a radiocarbon chronology. Aire Shelter 2 and its environs appeared on the Register of the National Estate (Mulvaney, 1982).

Dune limestone shelters provide an environment suitable for bone preservation. After excavating about half the deposit at Aire Shelter 2 (Fig. 2), Mulvaney found more than 50 bone artefacts along with 1500 pieces of flint in 2 m of stratified shell midden, nearly all above a radiocarbon age of 346—482 cal. BP (68% range), as discussed below. Mulvaney (1962) identified only eight stone "artefacts" (including one axe). His definition of "artefact" was clearly meant to indicate a tool (presumably a formal retouched type), in contrast with flakes. He argued that stone artefacts were less important than implements made of organic materials (like wood and bone) in recent prehistory, and proposed that the Aire Valley sustained Aboriginal camping grounds that were just as permanent as Spencer (1918: 114) had argued lay further inland. These debates are still with us (Richards, 1998), and a key issue is to identify the range of activities undertaken at specific sites.

The main aim of this paper is to re-consider site function for Aire Shelter 2 based on the results of a functional analysis of the stone artefacts and taking into account the available data. Specifically, I examine the hypothesis proposed by prior research that the faunal and lithic data from Aire Shelter 2 do indeed provide evidence of a hunter-gatherer base camp.

Research background

Since the study was completed 27 years ago, it is important to understand the research context at the time of the research and the limitations of the study. In 1981, I wanted to undertake a functional analysis of an entire Australian lithic assemblage employing the latest techniques of usewear and residue analysis (Fullagar, 1982). This was overly ambitious, and in the end the study focussed on one layer; and depended to a large extent on the tool-use experiments of others. The choice of Aire Shelter 2 as a case study for examining the potential of usewear and residues seemed obvious. Conventional typological techniques had provided little information about the technology or tool functions of the Aire Shelter 2 assemblage and revived interest in microscopic traces of use had recently been recognized in papers at a seminal conference in 1977 (Hayden, 1979). Although primarily based on my unpublished M.A. (Prelim.) thesis (Fullagar, 1982), I have updated the discussion based on more recent research.

The Aire Shelter 2 lithic assemblage was dominated by fine-grained flint (Figure 3) or marine chert found outcropping on the southern Australian coast, and Kamminga (1978) used this tool stone extensively in his Ph.D. thesis. The Australian flint is similar to the European flint that had recently been studied with success by Keeley (1980). Keeley was one of the first to rely largely on use polish viewed under

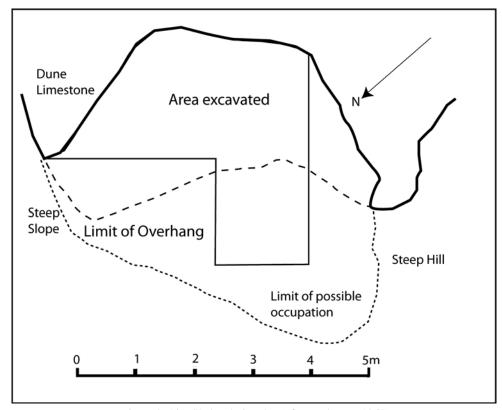


Figure 2. Aire Shelter 2 site plan (after Mulvaney 1962).

vertical incident light, and he defined polish types diagnostic of working particular materials such as wood, bone, skin and shell. A primary objective of my analysis was to explore the potential of this approach with an Australian assemblage in a palaeoecological setting. In addition, I wanted to assess the potential of studying organic residues on Australian stone artefacts and integrate these results with tool design and other contextual archaeological evidence.

Mulvaney's (1962) excavations covered an area of approximately 110 square feet (about 10 m²) down to a depth of about 8 feet (2.4 m), comprising about half the estimated deposit (Fig. 2). I therefore assume that the recovered assemblage includes a representative sample of site contents.

Initial inspection of the artefacts indicated that the Aire River stone material was largely unwashed (making it suitable for studying both residues and usewear), and permission was granted to move the assemblage from the National Museum of Victoria (now Museum of Victoria) to microscope laboratories at La Trobe University. Kamminga (1978), who had compiled the first extensive set of tool use experiments in Australia, was available to supervise my study. Kamminga (1980), and others (e.g., Odell, 1977) were sceptical of exclusive reliance on polish interpretation at high magnification for determining tool function and encouraged a combination of high and low magnifications, different lighting conditions and SEM (Scanning Electron Microscopy). Therefore, timely access to a relatively recent, unwashed flint assemblage with well-preserved bone seemed to offer an excellent case study to evaluate possibilities.

A synthesis of local palaeoecological and archaeological

 Table 1. Exploitation models.

		seasonality	Aire valley	Aire shelter 2
1	Lourandos, 1977a,b, 1980 Wetlands Coast Open forest, savannah, grasslands	all year spring, summer not known	all year	in inclement weather ^a
2	Coutts <i>et al.</i> , 1978; Coutts, 1981a,b Grasslands Dense Woodland Dry Sclerophyll Woodland Coast	spring, winter autumn, summer summer summer, autumn	summer, autumn	base camp with a wetland focus
3	Stuart, 1979; Head & Stuart, 1980 Closed Forest Tall Open Forest Open Forest/Woodland Coast Wetlands	summer summer summer summer winter	summer winter	temporary camp with coastal focus




Figure 3. Flint nodules in consolidated dune, cropping out in the Nene Valley, South Australia, 1985 (with Lesley Head).

work was also available to provide a history of the landscape and Aboriginal occupation in the Aire River valley and adjacent coast (Head & Stuart, 1980). Three exploitation models were initially considered (Table 1).

The previous research by Head and Stuart set the scene for my own because they had made proposals about settlement patterns in the local region. They had compiled comprehensive inventories of fauna and flora, including a plant food list based on local habitats. Despite difficulties in comparing data sets (there being little chronological depth or resolution in available archaeological excavations), Head and Stuart (1980) suggested that the evidence supported Aboriginal occupation of wetlands all year round with a constriction of movement in winter (cf. Lourandos, 1976). However, occupation was found to be most abundant and intensive along the coastal dunes, albeit on the wetland side. Head and Stuart (1980) imply that the coastal dune middens are the remains of the winter base camps.

Methods

Tool-use experiments. I undertook a limited number of tool-use experiments to provide confidence in identifying the main forms of usewear (polish, edge-rounding, scarring, striations) on flint recorded by others; and experience in recognizing diagnostic wear patterns from working wood, bone, highly siliceous plant and shell (Table 2, Figs 4, 5, 6). Following preliminary identification of graving tools in the Aire 2 assemblage, supplementary bone graving experiments were included. It nevertheless proved difficult for me to confidently distinguish the polish from graving bone in these brief (<10 minutes) experiments (Fig. 4). The experiments suggested that use polish as observed under vertical incident light at magnifications of about ×200 could form quite rapidly. It was also noted that edge fracturing and breakage could remove traces of polish and other usewear (as with the drilling experiment and possibly in the case of the dense

			-			
tool-use experiment number	mode of use	material worked	edge angle (degrees)	time (minutes)	polish removed by cleaning	
1	scraping	dense green wood	50	20	no	
2	scraping	bone	50	20	yes	
3	scraping	bone	90	10	yes	
4	sawing	bone	50	5	yes	
5	scraping	low density wood	70–80	15	yes	
6	graving	bone	70	5	yes	
7	graving	bone	115	6	no	
8	graving	bone	80	3	yes	
9	graving	bone	70	5	yes	
10	graving	bone	90	5	yes	
11	cutting	Typha reeds	35	10	yes	
12	drilling	Cellana shell	45	5	no (broken)	

Table 2. Usewear was documented on a selection of 12 experimental flint tools.

wood scraper). Only the reed cutting experiment produced a very bright glossy polish easily visible at relatively low magnification.

Examination of artefacts. Artefacts had not been previously washed, so that adhering sediment was common. Examination proceeded in four stages.

- 1 Preliminary examination involved observations under a Wild M8 stereomicroscope (×10–×20); initial cleaning (including washing in warm tap water as required) to remove any loose sediment; and recording to document technological attributes.
- 2 Artefacts were then examined specifically for residues under the Wild M8 stereomicroscope (×12–×100) and other forms of usewear. Artefacts with no residues were set aside for further cleaning.
- 3 All artefacts without residues were cleaned with ethanol to remove greasy films that might obscure polished edges.
- 4 All artefacts were examined under an Olympus BHM reflected light microscope at various magnifications (×50, ×100, ×200, and ×1000). Use-polish was documented although diagnostic polish types were rarely identified with confidence.

Records documented presence, distribution and form of striations, edge rounding, abrasion and polish.

The study focussed on usewear although residues were noted. At that time, I had insufficient experience to hazard more than possible residue identifications, with the exception of bone, which was abundant in the site and with which I had experimented in most detail.

Aire Shelter 2

Stratigraphy and dating. Aire Shelter 2 sediments consisted of sand and shell in five layers (Mulvaney, 1962): Layer 1 is a clean grey or yellow sand; Layer 2 is a compact grey black sand with charcoal and shell; Layer 3 is a grey ashy sand; Layer 4 is a clear yellow sand with a basal date on charcoal 370±45 (R-728); and Layer 5 is a yellow sand with ashy bands that is lying on decomposed rock (Fig. 7). The radiocarbon age in Layer 4 calibrates to a calendar age of 414±68 cal. BP (346–482 cal. BP with a 68% range) (using http://www.calpal-online.de/). The calcareous sand sediments appear to be typical of coastal middens in protected rock shelters along the western Victorian coast. In contrast with Aire Shelter I, also excavated by Mulvaney,

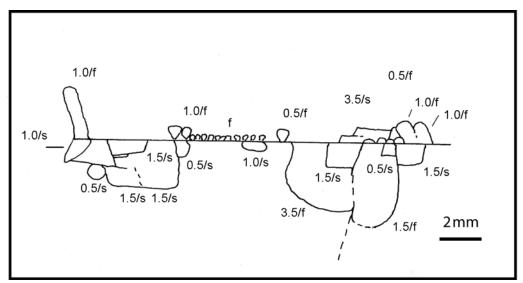


Figure 4. Flint experiment 1. Usewear on a scraper after 20 minutes of working dense wood. The numerator shows scar width in mm and the letters indicate terminations, f = f feather termination; g = f feather termination.

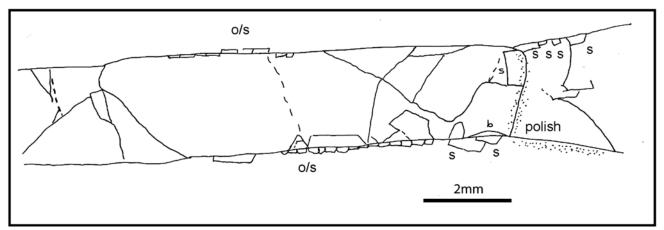


Figure 5. Flint experiment 3. Usewear on a burin used to grave bone for 10 minutes; o/s inidicates overlapping step scars.

Aire Shelter 2 was found to be intact with little disturbance from burrowing animals and with excellent preservation of bone.

Human remains. Finds included shell, bone and stone, and a human burial (Table 3). The human bones were found overlying, and not therefore part of, Layer 2, but there were no associated grave features (Mulvaney, 1962). David Clarke (Victoria Archaeological Survey), Johan Kamminga and Neville White (La Trobe University) re-examined these remains housed at the Museum of Victoria. The measurements and features indicated a young male in his early twenties, 168 cm tall, with no evidence of cremation, no tooth avulsion, no artificial deformation and no palaeopathology. Cause of death was unknown (Fullagar, 1982: 117–119).

Faunal remains. The abundance of shellfish was never documented in detail, although faunal data presented in Mulvaney (1962) indicate that *Brachidontes rostratus* and *Subninella undulata* are the only marine species present throughout the deposits. *Velesunio* sp. is only present in the earlier Layers (3, 4, and 5). *Brachidontes rostratus* and *Subninella undulata* are also the most common shellfish

species at nearby sites recorded by Iain Stuart, and numerous excavations by the Victoria Archaeological survey (Coutts *et al.*, 1976).

Identifications of other faunal remains were made with assistance from David Clarke (then Victoria Archaeological Survey), and Joan Dixon with her colleagues at the then National Museum of Victoria. Bones were identified to species and minimum numbers calculated (Table 4). The Minimum Number of Individuals (MNI) for each taxon suggests the consistent importance of birds and increasing importance of small mammals (Table 4). Eggshell is also present in Layers 2, 3 and 4 (Table 5). Bone, shell and bone are most abundant in Layer 2. All animals represented, including the dingo, could have been food sources (following Dawson, 1881 and Smyth, 1878), although several are likely to be the remains of scavengers and other predators. The evidence for eating snake is supported by Smyth (1878: 252) but not Dawson (1881: 96). Every habitat that could account for these animals can be found within a 2 km radius of the Aire Shelter 2 site.

The most numerous species by MNI is Pacific Black Duck (*Anas superciliosa*) of which there are 10 (Table 4). The only other bird species identified was Black Swan (*Cygnus atratus*), from fragile eggshell only. Ducks congregate along

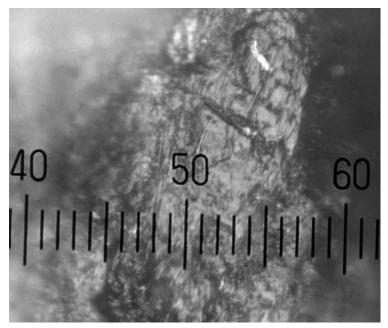


Figure 6. Use-polish, rounding and striations on the used bit of an experimental flint burin used for 15 minutes. Scale divisions are 0.01 mm.

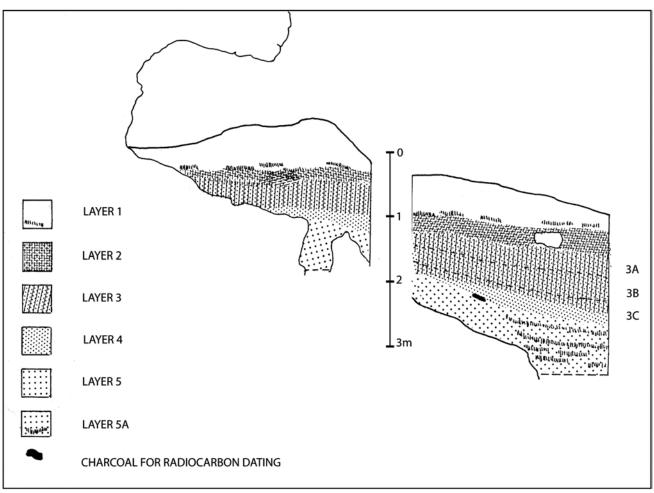


Figure 7. Aire Shelter 2: stratigraphic cross section (after Mulvaney, 1962: 6).

the coast in May and June (winter) although available at other times; swan egg is expected in winter; and the snake suggests a spring-summer occupation. Consequently, as judged by these seasonal indicators, the shelter could well have been occupied all year round (Table 6).

The frequency and composition of bones indicate relatively good preservation (pitting was the most common form of attrition) and suggest that whole carcasses were not brought back the shelter. Tooth marks are scarce (less than 1% bones). Only 74 whole bones out of a total of 1,135 were present (Table 6). The differential representation of anatomical components indicates selection of longer bird and mammal bone (Tables 7, 8).

Quantified data for other taxa also indicate that birds (specifically Black Duck) probably dominated the target species, despite numerous individual bone counts and a relatively high number of unidentified bones. The relatively high number of bird long bones suggests selection of these elements (Table 8). Similarly, the relatively high number of mammal long bones (most of which are not identifiable as to element) also suggests deliberate selection.

Five families of mammal were found: Macropodidae (kangaroos), Phalangeridae (possums), Petauridae (gliders), Peramelidae (bandicoots) and Dasyuridae (native cats). Also presented are Rodentia (native rats and mice) and Carnivora (dingo and seals). Pisces are represented by Labridae (parrot

Table 3. Aire Shelter 2, site contents; number of artefacts (mass, in grammes, indicated in parentheses). P, present, no other details available; A, absent; * 136 is the total weight (layers 3a + 3b + 3c) of layer 3; em-dashes indicate data unavailable.

contents				la	yer				total
	1	2	3a	3b	3c	4	5	5a	
flint implements	23	107	34	20	11	11	6	3	215
flint waste flakes	83	853	133	75	67	96	50	10	1367
flint cores	5	15	3	4	3	4	1	0	35
total flint	111(382)	975(6757)	170(539)	99(714)	81(514)	111(419)	57(139)	13(51)	1617(9515)
other stone	1	12		4	7	2	1	0	197
all stone	112	987	170	103	88	131	58	13	1814
bone tools	5	29	7	7	5	11	0	0	64
other bone	165	412	262	_		230	0	6	1075
all bone	160(120)	441(268)	281	(136)*		241(108)	0	6(2)	1129(634)
rock platform shell	lfish P	P	P	P	P	P	P	P	P
sandy beach shellf	ìsh A	Α	A	A	A	Α	A	A	A
freshwater shellfish	h P	A	A	P	A	A	A	A	A

Table 4. Aire Shelter 2: bones from the excavation, with Minimum Number of Individuals (MNI) and estimates of animal live weights.

live	-weight (kg)	1	2	3	4	5	5a	total
Teleostomi								
Labridae		0	1	1	1	0	0	3
Reptilia								
Elapidae		1	—	1	1	0	0	3
Aves								
Anas superciliosa	1–5	1	3	3	3	0	0	10
Marsupialia								
Macropus giganteus	>40	0	0	0	1	0	0	1
Macropus rufogriseus	15-20	0	1	2	0	0	0	3
Wallabia bicolor	15-20	0	1	0	0	0	0	1
Thylogale billordierii	5-10	0	2	1	0	0	0	3
Macropidae indet.								
Trichosurus vulpecula	1–5	1	0	1	0	0	0	2
Pseudocheirus peregrinus	<1	1	1	1	1	0	0	4
Petaurus australis	<1	0	1	1	0	0	0	2
Petauridae indet.								
Isoodon obesulus	1–5	1	0	0	0	0	0	1
Antechinus stuartii	<1	1	0	0	0	0	0	1
Sminthopsis leucopus	<1	1	0	0	0	0	0	1
Rodentia								
Rattus fuscipes	<1	1	2	1	0	0	0	4
Rattus lutreolus	<1	3	0	0	0	0	0	3
Mastacomys fuscus	<1	3	0	0	0	0	0	3
Carnivora								
Canis familaris	15-20	0	1	0	0	0	0	1
Neophoca cinera	>100	0	1	0	0	0	0	1
Arctocephalus doriferus	>100	1	1	0	0	0	0	2
total		15	15	12	7	0	0	49

fish), and Reptilia by Elapidae (snakes). The ratio of land mammal bone to bird bone increases through time, and is probably associated with increased frequency of worked bone linked to the selection of bone for bone point production (Table 9). The null hypothesis, that the relationship between bird bones and non-bird bones was due to sampling error alone, was rejected at the 0.01 level of significance ($\chi^2 = 177.22$, d.f. = 3).

Analysis of the faunal remains indicate the people occupying the shelter hunted duck, kangaroo, wallaby, thylogale as well as some low numbers of other animals. Of significance here is the high number of modified mammal bones which, although largely of indeterminate species, are relatively thick specimens and probably derive from kangaroo and wallaby. Given the relatively high proportion of modified bones (bird and mammal), I argue that these taxa were most likely targeted for the production of bone artefacts.

Table 5. Aire Shelter 2: Black Swan (*Cygnus atratus*) egg shell.

layer	weight (g)	%	
1	0	0	
2	14.6	71.0	
3	1.6	8.0	
4	4.1	20.0	
5	0	0	
5a	0.2	1.0	
total	20.5	100	

Bone artefacts. In the Aire Shelter 2 bone assemblage, there are 17 simple uni-points and 15 complex uni-points and 12 bi-points identified in the bone assemblage (Fig. 8). There were also three broken tips, probably deriving from spatulate uni-points. Of the pieces of graved bone 13 blanks had been cut with grooves, but otherwise unmodified (Figs 9, 10). Graved bone makes up a significant proportion of bone by weight and number for each layer, and there is good correlation between graved bone and mammal bone, bone points and all bone, graved bone and all bone, and between graved bone plus points and mammal bone. There is a lower correlation between bird bone and modified bone (Tables 9, 10, 11).

Two techniques were employed by the Aboriginal occupants of Shelter 2 to manufacture bone points. First, the groove and splinter technique involved graving an outline on long bones (mostly macropod tibias) with a burin tip, gouging and splitting with stone wedges (Figure 11) to detach a blank (the bone splinter), and grinding with local sandstone, calcarenite or dune limestone blocks to shape and sharpen the points. Second, snapping and splitting technique involved breaking the ends of long bones, splitting the bone longitudinally and then grinding to shape the bone tool tips.

The nature and function of the Aire Shelter 2 bone points has been further investigated by Webb (1987) who determined that only one bone tool (a spatula point from a macropod fibula found in Layer 3) could be assigned a definite function based on her extensive experimental study of usewear and residues: wedging shellfish from rocks. Other bone points were assigned a few possible/probable functions including fish hooks, piercing dry skin, and




Figure 8. Aire Shelters 1 and 2: bone artefacts (reproduced from Mulvaney, 1962: plate III, with permission from the author and the *Proceedings of the Royal Society of Victoria*).

stabbing mammals, all with a relatively low rate of breakage. In contrast with other bone point assemblages, Aire Shelter 2 does not have good evidence for the extensive use of bone artefacts. Webb (1987: 81) concluded that these factors supported the hypothesis that certain layers represented "specialist bone-tool manufacturing activity" at the site.

In summary, the faunal evidence suggests sparse food remains from marine, rainforest, wetland and lightly wooded habitats. Shellfish abundance could not be reliably estimated because the remains had not been collected and no quantitative data were available. Pacific Black Duck (Anas superciliosa) may have been the most common target. Analysis of the bone artefacts indicates an industrial site function, specifically the manufacture of bone points which is particularly prevalent in Layer 2. Bone points are shown to have a variety of functions that probably include: shellfish wedge, skin and bark scrapers, fish hook/gouge, skin awls and tools for piercing flesh (possibly projectile armaments

or daggers). However, the presence of grooved bone, the low incidence of breakage and the low frequency of developed usewear indicate a bone point manufacturing locale.

Stone artefacts. I recorded 1769 flakes and fragments and 45 cores (total 1814) in the Aire 2 stone artefact assemblage. There are difficulties reconciling this total with the lower estimate (1790) published by Mulvaney (1962). Discrepancies in the figures are best accounted for by bag breakage, my inclusion of even the smallest fragments, and counting errors, but these are unlikely to have an impact on the functional analysis of stone tools.

Of a total of 1814 analysed stone specimens, 242 flakes and fragments had traces of use on 324 edges (Tables 12, 13) and one out of 45 cores (Table 14) had traces of use on two edges. Although a variety of tool stone is present, the assemblage is dominated by flint, easily obtained from the adjacent coast a few kilometres to the south. A few cores had

Table 6. Aire Shelter 2: seasonality indicators and behaviour of Black Swan (*Cygnus atratus*) and Black Duck (*Anas superciliosa*) (after Gaughwin, 1978).

name	Cygnus atratus Black Swan	Anas superciliosa Black Duck.
habitat	Large, permanent lakes fresh or brackish. Estuaries.	Found wherever there is water; fresh, brackish or saline.
breeding season	Winter but varies with rainfall. Nest on land, on islands or among swamp vegetation. Clutch size up to 10, average 5.5 eggs.	Mainly spring. July-October in extreme South. Nine eggs.
congregation	Summer—main moult period. On small islands of lakes etc., dense congregations may occur. Gather in thousands.	Largest congregation on coast in May–June. Otherwise in smaller groups, pairs or singly.
average weight	6270 g (males) and 5100 g (females).	1114 g (males) and 1025 g (females).
feeding	Algae and weeds.	Dredging, stripping, and filtering. Seeds, crustaceans, molluscs, and insects.
nesting	Mound of reeds in shallow water or on islands.	Ground, stumps, trees, limbs, thick <i>Melaleuca</i> ti-tree, <i>Xanthorrhea</i> sp.
moulting	After breeding.	Pre-nuptial, post nuptial.
additional comments	Widespread across whole continent in locations with standing water. Moult and are unable to fly after breeding season.	Very wary, alert. Very compact in flocks.
archaeological evidence	Aire Shelter 2, Glenaire: egg shell.	Aire Shelter 2, Glenaire: tibia, carpometacarpal, bill.






Figure 9. Aire Shelter 2, layer 2: burin (artefact 85, length 2.4 cm). Left: area of dorsal retouch (inside the bracket) and step scar and rounding on the snapped burin edge (within the rectangle). Right: detail of area within the rectangle with the white bone residue in the base of the step fracture indicated by arrows. Note the edge rounding and small flake scars on the used edge.

Table 7. Aire Shelter 2: frequencies of animal taxa present; wt weight (g).

	laye	er 1		laye	er 2		laye	er 3		lay	er 4		lay	er 5
taxa	no.	wt	whole bone	no.	wt	whole bone	no.	wt	whole bone	no.	wt	whole bone	no.	wt
Teleostomi														
Labridae	0	0	0	1	0.15	0	1	0.29	0	2	0.82	1	0	0
unidentified Teleostomi	6	0.63	3	41	4.95	9	23	1.82	4	13	1.8	3	0	0
Reptilia														
Elapidae	20	3.16	20	0	0	0	3	0.31	3	2	0.18	2	0	0
Aves														
Anas superciliosa	2	1.2	0	10	5.77	0	9	4.72	0	7	5.35	0	0	0
unidentified bird	22	23.75	0	112	35.97		129	37.05	4	116	35.87	0	0	0
Marsupialia														
Macropus giganteus	0	0	0	0	0	0	0	0	0	0	0	0	0	0
Macropus rufogriseus	0	0	0	1	0.42	1	3	3.66	0	0	0	0	0	0
Wallabia bicolor	0	0	0	1	0.41	0	0	0	0	0	0	0	0	0
Thylogale billardierii	0	0	0	14	13.08	1	3	1.6	0	0	0	0	0	0
unidentified macropod	8	1.75	1	19	8.31	1	6	9.01	0	1	0.26	0	0	0
Trichosurus vulpecula Pseudocheirus	4	8.59	0	0	0	0	1	0.47	0	0	0	0	0	0
peregrinus pereginus	3	0.12	3	1	0.45	0	1	0.21	0	1	0.25	1	0	0
Petaurus australis	1	0.34	0	3	0.8	0	2	0.91	0	0	0	0	0	0
Petauridae	0	0	0	0	0	0	1	0.11	0	1	0.1	0	0	0
Isoodon obesulus	0	0	0	0	0	0	0	0	0	0	0	0	0	0
Antechinus stuartii	1	0.01	0	0	0	0	0	0	0	0	0	0	0	0
Sminthopsis leucopus	1	0.01	0	0	0	0	0	0	0	0	0	0	0	0
Rodentia														
Rattus fuscipes	1	0.01	0	3	0.3	0	2	0.18	0	0	0	0	0	0
Rattus lutreolus	6	0.5	0	0	0	0	0	0	0	0	0	0	0	0
Mastocomys fuscus	8	1.9	0	Õ	0	0	0	0	0	0	0	0	0	0
unidentified Muridae	39	2.43	5	3	0.15	2	0	0	0	0	0	0	0	0
Carnivora														
Canis familiaris	0	0	0	1	1.85	0	0	0	0	0	0	0	0	0
Neophoca cinera	0	0	0	1	5.29	0	0	Ō	0	0	0	0	0	0
Artocephalus dociferous		42.19		3	8.9	0	0	Ō	0	0	0	0	0	0
Pinnipedia	0	0	0	1	2.65	1	0	0	0	0	Ö	0	0	0
unidentified Mammalia	115	32.82	6	188	173.8	0	97	75.25	1	65	59.75	0	6	1.5
unidentified bones	0	0	0	38	4.24	0	0	0	0	32	2.49	0	0	0
totals	160	119.6	38	441	267.5	16	281	135.6	12	241	108.3	7	6	1.5




Figure 10. Aire Shelter 2, layer 2: bone point rejected during manufacture using groove and splinter technique, length 5 cm. Traces of chopping from bipolar wedging to remove the blank are visible within the areas indicated by the brackets.

Table 8. Aire Shelter 2: distribution of bones by anatomical component; the asterisk (*) indicates tooth marks on one bone from each class.

1 . 1				bone	. •		dified bon		
higher taxa	taxa	component	no.	whole	uncertain	graved	cut blank	uncut	tool
Teleostomi	Labridae	dentary	1	0	1	0	0	0	0
	unidentified	vertebra	1	1	0	0	0	0	0
		rib	8	8	0	0	0	0	0
		spine	8	0	0	0	0	0	0
		facial	24	0	0	0	0	0	0
Aves	A. superciliosa	tibia	4	0	0	0	0	0	0
	C	arpometacarpal	5	0	0	0	0	0	0
	unidentified	digit	1	1	0	0	0	0	0
		claw	1	1	0	0	0	0	0
		long bones	110	0	0	0	2	0	0
Marsupialia	M. rufogriseus	rib	1	1	0	0	0	0	0
-	W. bilcolor	incisor	1	1	0	0	0	0	0
	T. billardieri	facial	5	0	0	0	0	0	0
		vertebra	1	0	0	0	0	0	0
		ulna	1	0	0	0	0	0	0
		carpal	1	1	0	0	0	0	0
		humerus	1	0	0	0	0	0	0
		tibia	2	0	0	0	0	0	0
		fibula	1	Ö	1	Ö	Ö	Ö	Ö
		metatarsal	1	0	0	0	0	0	0
	Macropodidae	incisor	1	0	0	0	0	0	0
		rib	6	0	0	0	0	0	0
		scapula	1	0	0	0	0	0	0
		vertebra	1	0	0	0	0	0	0
		clavicle	1	Ö	Ö	Ö	Ö	Ö	Ŏ
		innominate	*2	Ö	Ö	ő	Ö	Ö	ő
	Macropodidae	tibia	7	Ö	0	Ö	0	0	0
	P. peregrinus	maxilla	1	Ö	ő	Ő	Ö	Ö	0
	P. australis	dentary	1	0	0	0	0	0	0
		molar	1	0	0	Ő	Ö	0	0
		ulna	1	0	0	0	Ö	0	0
Rodentia	R. fuscipes	maxilla	2	0	0	0	0	0	0
	<i>J</i> 1	dentary	1	0	0	0	0	0	0
		vertebra	1	1	0	0	0	0	0
	Muridae	innominate	1	0	0	0	0	0	0
		metapodial	1	1	0	0	0	0	0
Carnivora	C. familiaris	rib	1	0	0	0	0	0	0
	N. cinera	incisor	1	0	0	0	0	0	0
	A. doriferus	frontal	1	0	0	0	0	0	0
	~	incisor	2	0	0	0	0	0	0
	unidentified	teeth	2	0	0	0	0	0	0
unidentified	mammals	rib	26	0	0	0	0	0	0
		vertebra	1	0	0	0	0	0	0
		long	*138		4	22	11	2	14
		tabular	21	0	0	0	0	0	0
totals			441	16	6	22	13	2	14

a high proportion of cortex, suggesting flint was transported as relatively complete nodules (perhaps after removing a few flakes to test quality). Studies by L. Scott Virtue (pers. comm.) indicate that the average weight of nodules we collected during 1982 on the adjacent beach is 194.5 g.

An estimate of the total weight of excavated flint (9512.5 kg) suggests that collection of about 50 flint nodules could account for all the flint from the excavations (about 50% of the estimated total floor space), of which about 70% came from Layer 2.

Table 9. Aire Shelter 2: analysis of modified bone, and abundance of birds versus land mamr
--

	layer 1	layer 2	layer 3	layer 4	total
modified bird bone counts (%)	2 (10)	2 (2)	3 (2)	2 (2)	
all bird bone counts	21	122	138	123	404
modified bird bone weight g (%)	1.63 (7)	0.85(3)	0.55(1)	4 (10)	
all bird bone weight g	24.99	25.05	41.77	41.22	133.03
modified land mammal bone counts (%)	11 (8)	50 (22)	25 (22)	9 (13)	
all land mammal bone counts	136	233	114	68	551
all modified land mammal bone counts (%)	17.71 (21)	81.18 (38)	33.96 (37)	5.02(7)	
all land mammal bone weight g	85.95	216.4	91.23	67.79	461.37
all bird : total bone counts %	13	34	55	64	
all land mammal: total bone counts %	87	64	45	36	
	100	100	100	100	
all bird: total bone weight %	23	10	31	38	
all land mammal: total bone weight %	77	90	69	62	
_	100	100	100	100	
total bird + land mammal bone counts	157	355	252	191	955
total bird + land mammal bone weight g	110.94	241.45	133	109.01	594.4

Functional Analysis of Stone Tools

The artefacts in Layer 2 identified as utilized were subjected to detailed study that included illustration and documentation of utilized edges (e.g., Fig. 12). Appendix 1 presents details of the results. Artefacts in Layers 1, 3, 4 and 5 were subjected to less intense microscope analysis aimed at identifying retouch, utilized edges and likely mode of use (Fig. 13). Nine classes of tools were recognized on the basis of how the edges were used. The analysis considered the motion used, but also took into account the worked material. I classified the function of many artefacts as "uncertain," because the wear traces, although undoubtedly from use, were insufficiently developed and I could not identify the residues taxonomically.

I distinguished between scarring from usewear and retouch from hard hammer percussion on the basis of qualitative experiments that indicated hard hammer retouch caused larger flake removals with distinct focal points/cones of percussion. I identified 42 retouched edges on 33 individual artefacts in Layer 2 (Appendix 1). My estimated number of retouched flakes excludes retouch that may have been caused by pressure flaking since there was insufficient time to undertake appropriate experiments.

Graving tools. Two classes of graving tools were identified: burins and nosed gravers. Unlike the burins defined by McCarthy (1976: 38), burins from Aire Shelter 2 do not have backing retouch, but are identified by the presence of a burin spall and use scarring on the dihedral edge. Four burins were found in Layer 2 (including artefact 85, Fig. 6). Nosed gravers were made by retouch to form two adjacent concavities in plan-view, or notches (Fig. 12, artefact 13).

Usewear patterns on burins used for graving bone include hinge and feather fractures on the burin bit and slight step fracturing along the dihedral edge; those used for scraping



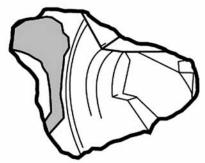


Figure 11. Aire Shelter 2, layer 2: flint wedge (artefact 33). Left: bipolar damage (scale is 1 cm). Right: sketch of artefact 33.

Table 10. Aire Shelter 2: correlation of bone classes.

	bone tools	blanks plus graved bone	all modified bone	
bird	0.690	0.110	09.44	Pearson's <i>r</i>
	0.156	0.443	0.282	significance
land mammal	0.710	0.980	0.890	Pearson's <i>r</i>
	0.146	0.008	0.057	significance
bird + land mammal	0.990	0.860	0.980	Pearson's <i>r</i>
	0.004	0.071	0.011	significance

Table 11. Aire Shelter 2: distribution of bone tools and blanks; GS number of bone specimens with Groove and Splinter
technique.

	laye	er 1	laye	er 2	laye	r 3a	laye	er 3b	lay	er 3c	lay	er 4
tool class	n	GS	n	GS	n	GS	n	GS	n	GS	n	GS
simple unipoint $(n = 17)$	0	0	1	0	4	3	2	1	4	3	6	4
complex unipoint $(n = 15)$	2	1	8	7	0	0	3	2	0	0	2	2
simple bipoint $(n = 4)$	1	1	2	2	1	0	0	0	0	0	0	0
complex bipoint $(n = 8)$	1	1	2	2	1	1	2	2	1	1	1	1
broken point $(n = 3)$	1	1	1	1	1	1	0	0	0	0	0	0
cut blank	0	0	13	13	0	0	0	0	0	0	0	0
uncut blank	0	0	2	2	0	0	0	0	0	0	0	0
all bone tools and blanks	5	4	29	27	7	4	7	5	5	4	11	9
all stone gravers	4		39		6		2		2		1	

bone generally have more crushed edges and more feather fractures relative to hinge terminations (Stafford, 1977: 245). Despite unequivocal evidence of use, I was unable to confidently distinguish polish features diagnostic of bone working (suggesting that as for my experiments each tool was not used for very long). Unless distinct bone or wood polish is present (Keeley, 1980: 42, 49), the type of fractures on

their own are not diagnostic of graving a particular material (Kamminga, 1978: 268; Odell, 1978: 323–341). I argue that bone working is most likely because fractures are consistent with working a hard material (wood or bone); bone residues occur within scars on a few burin bits (Fig. 8); and numerous bones have graving marks (Fig. 9).

Table 12. Aire Shelter 2: all utilized flakes and fragments by raw material and mode of use. Flint accounts for 88.8% of total count.

tool stone	mode of use	1	2	3a	3b	3c	4	5	5a	totals
flint	bipolar	2	5	0	0	0	0	0	0	7
flint	nosed graver	4	34	5	2	1	1	2	0	50
flint	burin	0	4	1	0	1	0	0	0	6
flint	scraper	8	58	20	7	5	5	2	2	107
flint	drill	1	4	0	0	0	1	0	0	6
flint	cutting	0	5	0	3	0	1	0	0	9
flint	haft	0	1	0	0	0	0	0	0	1
flint	adze	2	4	0	0	0	0	0	0	6
flint	uncertain	5	52	12	9	7	6	2	1	98
flint	no. edges	28	167	38	21	14	14	6	3	291
flint	no. pieces	23	107	34	20	11	11	6	3	215
quartz	awl	0	1	0	0	0	0	0	0	1
quartz	graver	0	1	0	0	0	0	0	0	1
quartz	uncertain	0		0	0	0	0	1	0	1
quartz	no. edges	0	2	0	0	0	0	1	0	3
quartz	no. pieces	0	2	0	0	0	0	1	0	3
quartzite	scraper	0	0	0	0	0	1	0	0	1
quartzite	no. edges	0	0	0	0	0	1	0	0	1
quartzite	no. pieces	0	0	0	0	0	1	0	0	1
sandstone	hammer-stone	1	5	3	2	1	0	0	0	12
sandstone	mortar	0	2	1	0	0	0	0	0	3
sandstone	pestle	0	1	1	0	0	0	0	0	2
sandstone	uncertain	0	4	1	2	2	1	0	0	10
sandstone	no. edges	1	12	6	4	3	1	0	0	27
sandstone	no. pieces	1	9	4	4	2	1	0	0	21
trachyte	hatchet	0	0	0	1	0	0	0	0	1
trachyte	no. edges	0	0	0	1	0	0	0	0	1
trachyte	no. pieces	0	0	0	1	0	0	0	0	1
limestone	scraper	0	1	0	0	0	0	0	0	1
limestone	no. edges	0	1	0	0	0	0	0	0	1
limestone	no. of pieces	0	1	0	0	0	0	0	0	1
total no. used	I flakes and fragme	ents								242
	sed flakes and frag									
	s which includes of									
	eimens examined (
	sed edges (324 on									

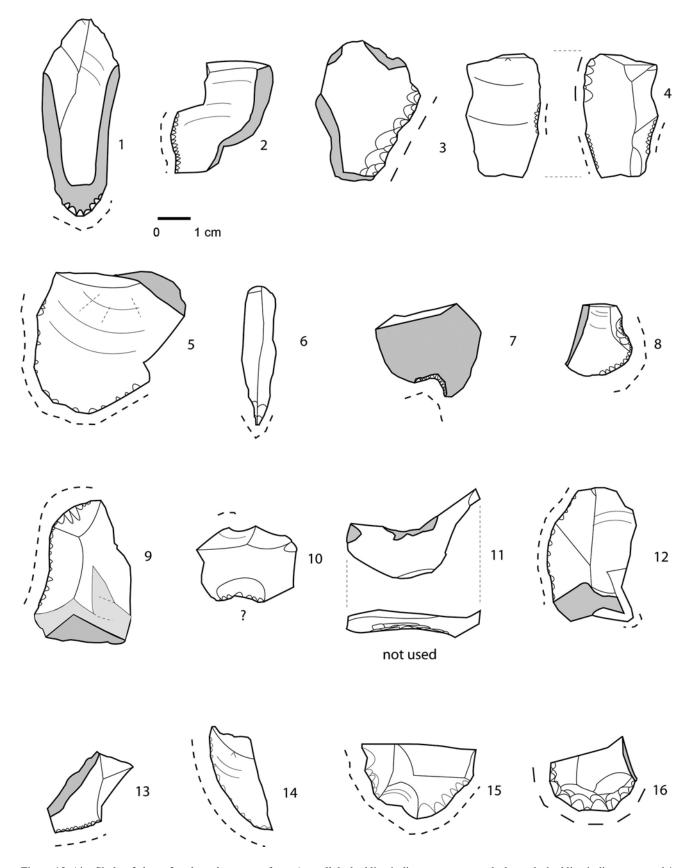


Figure 12. Aire Shelter 2, layer 2: selected stone artefacts. A small dashed line indicates usewear and a large dashed line indicates retouch/ edge sharpening and usewear. Shading indicates cortex. The scale is 1 cm. With the exception of no. 6, which is quartz (cf. Fig. 17), all artefacts are of flint. Numbers correspond with those in the Appendix. Scrapers: 1–5, 8, 9, 13–16; awl: 6; uncertain: 7, 10; graver and knife: 12; unused: 11.

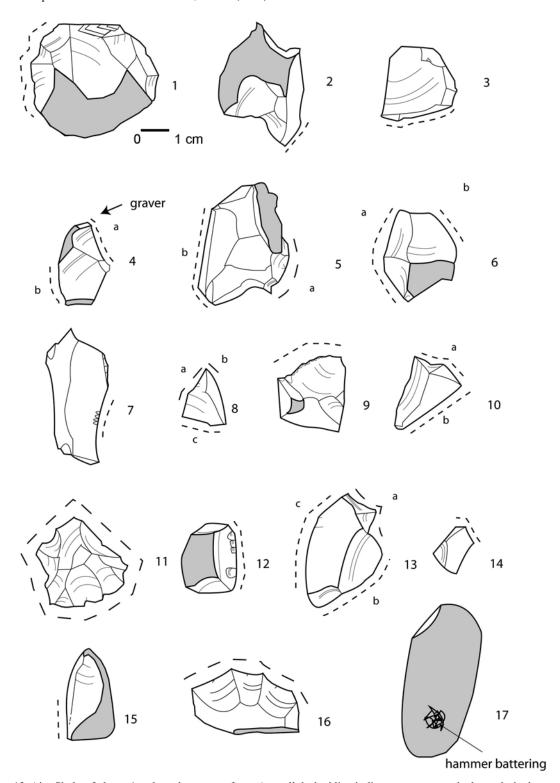


Figure 13. Aire Shelter 2, layer 1: selected stone artefacts. A small dashed line indicates usewear and a large dashed line indicates retouch/edge sharpening and usewear. Shading indicates cortex. The scale is 1 cm. Artefacts in layer 1 were not examined in the same detail as artefacts in layer 2. All artefacts are flint flakes with scraping/cutting functions except 17 (hornfels hammerstone), 4 (flint graver) and 8 (flint drill bit); 13 is a flint notched scraper with graving usewear.

Bipolar damage on artefacts. Three artefacts with bipolar damage in Layer 2 were utilized as wedges. Two (artefacts 33 and 34) have bulbs and platforms with subsequent bipolar damage. Artefact 33 (Fig. 11), for example, is a light grey flint flake with 5% cortex and a clear bulb and platform. Adjacent to the proximal end are a central percussion ridge with rounded prominences, bilateral step scars, and internal cracks or "clefts" with un-detached flakes. Similar bipolar damage is on the directly opposed edge. The wear traces

are not due to manufacture nor is the piece a core. The rounding, scars and cracks probably results from wedging and is consistent with the damage on bone splinters (also from Layer 2) from which graved points have been removed (Fig. 8). This groove and splinter technique is described in other parts of the world (most famously at Star Carr by Clark [1954: 60, 183–184]), and Keeley's (1980: 46) experiments affirm the efficiency of the technique for splitting bone and the distinctiveness of the usewear pattern.

material				layers					totals
	1	2	3a	3b	3c	4	5	5a	
flint	83	853	133	75	67	96	50	10	1367
quartz	1	12	15	14	7	11	15	9	84
quartzite	0	5	1	1	0	0	0	0	7
sandstone	6	28	4	1	3	1	0	0	43
limestone	0	2	0	0	1	0	0	0	3
limonite	4	0	0	0	0	0	0	0	4
travertine	0	1	0	0	0	0	0	0	1
basalt	0	1	0	0	0	0	1	0	2
horfels	0	2	0	0	0	0	0	0	2
silcrete	0	0	1	0	0	0	0	0	1
trachyte	0	0	0	7	0	0	0	0	7
felspathic sediment	0	0	0	2	0	0	0	0	2
greenstone	0	0	0	0	0	3	0	0	3
uncertain	1	0	0	0	0	0	0	0	1
totals	95	904	154	100	78	111	66	19	1527

Table 13. Aire Shelter 2: distribution of all unutilized flakes and fragments by raw material. Flint accounts for 89.5% of total count.

Scrapers. Fifty-eight scraping edges were identified on 51 different flint specimens in Layer 2 (Table 12). I determined that 42 of these scrapers had distinct retouch from hammerstone percussion on 33 specimens, in addition to usewear (Appendix 1). Scraping different material produces a wide range of fracture patterns with considerable overlap (Kamminga, 1978: 211). Edge damage is usually produced more on the lower, contact face of the tool, although the upper face often sustains fracturing and perhaps commonly from scraping the tool on the backstroke (Kamminga, 1978: 206–207, 209). Many of the scrapers had edge damage on the bulbar surface, which was characteristically composed of small regular bending and feather fractures, some indistinguishable from fine retouch. Most scrapers had bifacial damage. It is sometimes not possible to distinguish retouch from utilization, especially with thinner edge angles where bending fractures are naturally more common. A more extensive experimental program is required in order to evaluate scar size and fracture type on retouched flakes.

Not all the artefacts identified as scrapers were retouched in terms of my definition (see above). Given my identification of many more retouched flakes, compared with the low incidence of retouch identified by Mulvaney (1962), I asked Paul Ossa (then at La Trobe University) to check my identification of retouch on a selection of scrapers with usewear and/or retouch, using European morphological typology in which he was expert (Table 15). Ossa identified retouch on 44 specimens including two examples of raclette retouch (very fine, continuous, abrupt retouch on thin flakes). Ossa's classification of retouch on 44 specimens is in contrast with my estimate of 33 and Mulvaney's estimate of only one with secondary retouch. I concluded that identification of intentional retouch was problematic without microscopic study and that Mulvaney's study grossly under-estimated the number of retouched flakes.

Multi-functional tools were defined as having a variety of tool combinations. If edges are used as the tool unit, the assemblage contained 22 side scrapers, eight end scrapers, nine denticulates and six gravers. Whether these types matched their utilitarian functions was not further investigated because most polishes were not distinctive enough without much more study. Two scrapers from Layer

2 (artefacts 35 and 90) had distinctive polish that most likely matches the very early stages in formation of phytolith polish (Figs 14, 15).

Knives and saws. Five pieces designated as cutting/sawing tools had small bending fractures within which one could observe smaller step fractures. The damage pattern, though similar to wear from a bone saw formed a much thinner working edge, < 1 mm, (Kamminga, 1978: 153). Generally the cutting edges are of low spine plane angles, falling within Kamminga's (1978: 76) angle classes I and II: 15–35°. Typically, bending fractures form on these edges, but well smoothed surfaces and edge rounding, together with the above factors, probably indicate sawing soft wood (Kamminga, 1978: 199).


Adzes. Only four adzes were identified in Layers 1 and 2. Artefact 37, made of dark flint with about 5% cortex, is a good example. It is a flake with both a bulb and a platform, and two edges have use-wear. The proximal end has pronounced, heavy bifacial fracturing with slight rounding and a dull polish. The distal end has been retouched, and has very slight rounding. The heavy damage on the proximal end could only be consistent with hafting the distal end. That is, it is unlikely that a hand held tool could sustain damage of this kind (Kamminga, pers. comm.; cf. Mulvaney, 1975: 125, hafting concept), and the fracturing is certainly unlike bipolar damage. The distal end displays wear consistent with hafting (very slight rounding from movement in the haft) and retouching to secure the flake. No residues are present. It is likely that this implement was hafted for use as an adze.

Table 14. Aire Shelter 2: distribution of cores by raw material.

stone			1:	ayers					total
material	1	2	3a	3b	3c	4	5	5a	
flint	5	15	3	4	3	4	1	0	35
quartz	0	0	1	2	1	4	0	1	9
quartzite	1	0	0	0	0	0	0	0	1
total	6	15	4	6	4	8	1	1	45

Table 15. Aire Shelter 2: analysis of scraper types by Paul Ossa.

class no.	artefact/scraper class	count	notes
1	side scraper, micro	2	
2	straight	5	
3	concave	1	
4	convex	8	
5	irregular	1	
6	graver	4	
7	end scraper micro	1	
8	end scraper	7	
9	backed side blade	1	
10	denticulate	5	
11	nosed scraper, micro	1	
12	nosed scraper	1	
13	beak and side scraper	1	composite tools
14	10 and 2	1	composite tools
15	10 and 4	1	composite tools
16	10 and 8	1	composite tools
17	10 and 6	1	composite tools
18	2 and 4	1	composite tools
19	10 and 6 and 4	1	composite tools
20	utilised flake	2	_
21	flake	2	no macroscopic evidence of use
22	chunk	1	no macroscopic evidence of use
23	truncated flake	1	no macroscopic evidence of use
24	blunted flake	1	no macroscopic evidence of use
total number	of scrapers	51	







Figure 14. Left: Aire Shelter 2: flint artefact 90, with unretouched, straight, utilized tool edge 119 (2 cm long) on left lateral margin (within bracket). See Appendix for details and Fig. 15 for image of usewear. Right: Great Glennie Island: unretouched flake with polished edge about 2 cm long (within bracket). The arrows show the directions of each hammer blow to detach the flakes.

Drills. Drills were found in Layers 1 (n = 1), 2 (n = 4) and 4 (n = 1). Distinctive wear patterns on drills are partly the result of the shape of the bit, but very broad bits have been noted elsewhere (e.g., Kamminga, 1978: plate 104). Tip snapping is a common, but not diagnostic feature of drilling, and all drills were identified by the characteristic fracturing of various types oriented along the edges leading to the apex (Kamminga, 1978: 203). Evidence for drilling shell was noted, but the material worked could not be identified from

the fracture patterns on the stone tools, although a small shell had both drilling and puncture marks (Fig. 16).

Awls. A possible quartz awl was identified (Fig. 17). Slight crushing at the tip and a spall removed from the apex may indicate use as an awl rather than as a drill (Kamminga, 1978: 149). Diagnostic features of awl use include striations emanating from the apex, but these were not observed in this case.



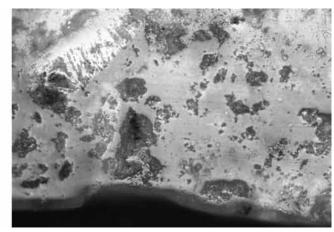


Figure 15. Left: Aire Shelter, layer 2. Unretouched flake (artefact. 90) with use polish. Right: Great Glennie Island. Unretouched flake with more developed use-polish of a similar kind.

Hatchet head. A broken edge ground hatchet from Layer 3B was identified by Mulvaney (1962: 9) as of classic Windang type, made on a split, waterworn cobble preserving cortex on the dorsal surface of the hatchet head, and flaking and light grinding along the utilized edge (Fig. 18). No other edge ground hatchets or fragments were found.

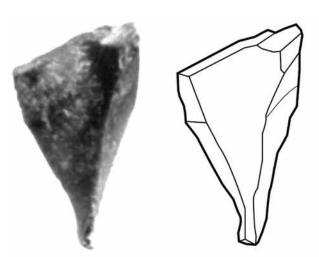
Grinding and pounding stones. Twelve hammerstones, three mortars and two pestles were identified on the basis of discrete surfaces or edges. Layer 2 contained five hammerstones, one mortar, and one pestle. One mortar and pestle from Layer 3A fit remarkably well (Fig. 19). An "uncertain" class included ground or otherwise modified artefacts which did not fit into the other categories. An attempt was made to look for the bevelled pounders recorded by Lourandos (1980: 266–269) at Cape Otway, but none were identified.

Uncertain. A large number of flaked stone artefacts could not easily be classified into functional classes, generally because the fractures were not diagnostic (e.g., bending fractures) and because of insufficient experimental data on polish formation. Often it was not possible to determine with certainty whether a tool was used for heavy duty scraping or for adzing, probably because these two modes of use probably overlap considerably since the forces at work are similar. In these cases, the tools were classified as having an uncertain mode of use.

Cores, flakes and fragments. Forty-five cores were identified on the basis of the presence of negative bulbs of percussion and the absence of positive bulbs of percussion: 35 of flint, nine of quartz and one of quartzite (Table 14). In Layer 2 there are 15 cores, all of flint, with an average weight of 20.2 g. The average number of discrete platforms is 3.9 per core.

Waste flakes included the following tool stone: flint, quartz, quartzite, sandstone, limestone, limonite, travertine, basalt, hornfels, silcrete, trachytes, felspathic sediment and unidentified beach cobbles. Waste flakes were divided into flakes and fragments (defined as having neither bulbs of percussion nor platforms). The most common flaked material was flint with 1,367 flakes and fragments. The ratio of fragments to waste flakes varied throughout the stratigraphic layers from 30% to 54%, and was 38% overall. In Layer 2, 274 (30%) waste flakes were broken. Blades (flakes with lengths more than twice the width) were rare (n = 56, 7% of the 842 flakes).

Hard hammer percussion seems to have been the most common manufacturing technique. Analysis of cortex suggests selectivity of flakes with a smaller area of cortex for use as tools (21% average compared with 33% on average for waste flakes), although a higher proportion of tools (62%) had cortex compared with waste flakes (48%). Cortex is probably not a key variable for tool selection. Since 46% of flint tools were fragments (lacking a distinct bulb and platform), there seems to be a high incidence of breakage, no






Figure 16. Aire Shelter 2. Left: drill (artefact 35). Right: shell with drilled hole (centre) and puncture marks. The shell about 2 cm long.




Figure 17. Aire Shelter 2, layer 2: quartz awl (cf. Fig. 12.6). Length 4 cm.

doubt in part due to the presence of inclusions. Some of the breakage was deliberate (e.g., production of burins). Edge shape was a more important criterion for tool selection than flake morphology.

Summary. Compared with the original macroscopic study, which yielded seven flaked tools, microscopic use-wear analysis recognized 291 utilized tool edges on 215 pieces of stone in Layer 2. Fine retouch was identified on 44 scrapers. Among the stone tools was a bone working toolkit that comprised burins, gravers, bipolar artefacts (used as wedges), presumably used with wooden or bone billets. Woodworking tools were also indicated by a variety of scrapers, adzes and the stone hatchet. Plant processing is shown by the cutting and scraping implements with phytolith polish and also suggested by the grinding stones. Some of the limestone implements have been used for pounding. Flint drills (and a possible drilled shell) indicate a toolkit for the manufacture of shell artefacts, possibly ornaments. It is possible that some flint scrapers were used for skin working, but a detailed set of experiments and further study of microscopic residues is required to test this proposition, because working on thin marsupial skin produces only faint wear traces on flint tools (Kamminga, 1982).

The activities indicated by the stone artefacts reflect outcomes from the collection of about 50 nodules of flint (each about 200 g) over several hundred years (perhaps only a few small collection episodes per year), with tasks linked to bone, wood, shell and skin. Bone working appears to be the most important industrial activity. Sparse food remains suggest only ducks (MNI = 10) from the lake, and shellfish (nearly all from the rocky coast) were consistently collected and brought back (along with a few other small animal

remains) into the shelter. The faunal analysis indicates selection and processing of mammal long bones, probably remains of locally hunted macropods.

Bone points are the most common tool types. Webb (1987) identified several probable functions, including fish gouges and skin working, but also demonstrated that relatively few bone tools were used, a feature which supports the proposition that manufacture of bone points was the dominant activity at Aire Shelter 2.

Discussion

What site function is indicated by the re-analysis of faunal and lithic assemblages from Aire Shelter 2? The site contents reflect a relatively rapid rate of accumulation in the last few hundred years. Quantification of shellfish abundance has not been estimated, although Mulvaney (1962) provided some shellfish species represented in each layer and only noted "numerous" shells in Layer 2. Total MNI counts (49) indicate ten birds, eight macropods above 5 kg, three fish, with three seals and a dog in the most recent levels. About 50% of the site sediment was excavated, and even if we double the MNI, faunal remains at this site reflect much smaller scale camping episodes than the vast middens visible on the coastal dunes (Head & Stuart, 1980). The entire cultural assemblage suggests low intensity of occupation and is inconsistent with base camp or semi-permanent occupation compared with the larger sites on the dunes. Faunal evidence from Aire Shelter 2 does not support a hypothesis for a base camp occupied over a long period. Instead, the data fit the proposal that site was a temporary camp, probably associated with small scale hunting trips by small groups.




Figure 18. Aire Shelter 2, layer 3B: Windang hatchet head. A 2×1 cm section was cut to identify the trachyte rock type, which is unknown in the Otway area.






Figure 19. Aire 2, layer 3A: calcarenite mortars and pestles.

On the other hand, the stone assemblage is not typical. The assemblage is characterized as amorphous because there is little evidence of intentional shaping of either flakes or cores into standardized forms. However, the assemblage is comprised of an uncommon frequency of utilized tool edges, many shaped by delicate secondary retouch. Nevertheless, retouch of tool edges has hardly exhausted the tools, with generally low intensity use of each tool. Parry and Kelly (1987) describe less formalized core production and expedient stone technologies for relatively mobile huntergatherers and more sedentary people who do not move residential base camps or logistical locations (special activity

locales/transit camps) over long distances. The presence of coastal flint suggests Aire Shelter 2 is more likely associated with residential/base camps to the south, on the coast about 2 km away, than further inland to the north.

Activities represented include a minor component of diverse food consumption from hunting and a major component of replacement, repair and maintenance of diverse material cultural items, bone point production being the most abundant. In her analysis of Layer 2 bone points, Webb (1987) found that eight were possibly unused and there was a high proportion of debitage (63%). She also noted that the frequency of breaks is low (38%) compared with other

bone point assemblages analysed. Diagnostic evidence for use of bone points for skin working was not found in any of the layers, and only one bone point in the entire assemblage was assigned a definite function: wedging shellfish off rock. Webb's (1987: 80) conclusion is that the Aire Shelter assemblage was a manufacturing site. These findings contrast with her usewear and residue analysis of Currarong bone, for which Webb (1987: 79) concluded that Lampert's (1971) interpretations were generally supported: smaller bone points were used for spearing fish, and larger points were used for skin scraping (but not as awls, as suggested by Lampert).

Rather than a semi-permanent base camp, the technological and faunal remains suggest that Aire Shelter 2 is more likely to have functioned mainly as a winter shelter used in the course of hunting/collecting expeditions, notably for ducks and eggs, both of which are most abundant in winter. Small meals were consumed at the shelter and various items of gear were replaced, repaired or otherwise maintained. A dominant activity appears to have been the collection of long bones specifically to manufacture bone points with scrapers and burins. The activities in Layer 2 could well represent craft activities undertaken within a shelter where hunters observed or waited for small mammal prey from a vantage that overlooks the wetlands (cf. Binford, 1978). The site certainly affords both seclusion and shelter from rain.

Burins are a technologically distinctive artefact form or implement type in Australia, and have been noted in several parts of northern and southern Australia (see review by Kamminga, 1982: 91–93). Clarkson (2007: 112) reports that burins or burinate retouch are particularly common in Wardaman assemblages from northern Australia. Hiscock (1993) describes a form of burinate retouch for the Hunter Valley.

The function of burins in Australia was reviewed by Kamminga (1982: 91-93), who examined 143 specimens from nine archaeological sites microscopically (mostly under a stereo-microscope with oblique incident light). He found usewear on only eight specimens, although the usewear was insufficiently developed to determine function with confidence. Moreover, most burin edges lacked usewear of any kind—a similar situation to that found for backed microlithic artefacts, which also often lack distinctive usewear. The scarcity of diagnostic usewear on these artefact classes visible under stereomicroscopes has been an impetus for the use of metallographic microscopes with vertical incident light, and the application of residue analysis in order to determine tool function (e.g., for backed artefact function: Robertson et al., 2009; Fullagar et al., 2009). Although not in the same technological class of stone tools, impact burins have also been interpreted as a distinct form of usewear on projectile points (Clarke, 1979), and have been noted in other functional studies (e.g., Akerman et al., 2002; McDonald et al., 2007).

The presence of burins together with a "groove and splinter" bone graving technology at Aire Shelter 2 has a parallel in Eastern Victoria. Flenniken and White (1985: 145–147) provide clear photographs of the Jack Smith Lake burins. Fullagar (1985) examined ten burins from Jack Smith Lake for Hotchin (1982), who analysed Aboriginal sites in the Gippsland Lakes region for his Ph.D. (Hotchin, 1990). The Jack Smith Lake burins and grooved bone (e.g., Hotchin, 1990: 153–154) were reported in association with both *Donax* middens dating to the last 500 years, and in association with older estuarine shell (*Ostrea angasi* and *Anadara trapezia*) middens, some dating between 3,000 and 4,000 years old (Hotchin & May, 1984: 16).

In contrast with the Aire Shelter 2 burins, which have minimal re-sharpening, Jack Smith Lake silcrete burins have several phases of re-sharpening characterized by large numerous burin spalls (see illustrations in White & Flenniken, 1985). The usewear, despite being formed on a different kind of tool stone, resembles the patterns on the Aire Shelter 2 tools and is therefore likely to indicate a similar function (Fig. 20). The double-notched scrapers preserve usewear on the protruding "nose" indicating sawing/cutting/ graving. Although I did not observe diagnostic bone polish, I suggest that these double-notched scrapers were used to cut deeper into the grooves, once burins had delicately initiated the line of cut. The evidence from the Aire Shelters and the Jack Smith Lake middens provides compelling evidence that carefully manufactured burins and snapped flakes for working bone were present in Aboriginal tool kits of the Late Holocene.

Conclusions

The Aire Shelter 2 bone assemblage is dominated by evidence for the manufacture of bone points, along with a minor component of the remains of food scraps. Through time, land mammal bone becomes more common and this correlates well with the incidence of bone point production. Bone points had a variety of functions, but the incidence of use was relatively low compared with other sites where usewear has been undertaken (Webb, 1987).

The stone assemblage has far more retouch than originally described by Mulvaney (1962), although it is mostly fine retouch and often overlaps in size with usewear. Nevertheless, the amount of retouch and usewear on each tool is generally low and consistent with relatively brief episodes of use, minimal re-sharpening and rapid discard. Some implements (like a few bone points) were used along the nearby coast (for fishing and gathering shellfish), and a broken hatchet head may have been used further afield, but for the most part the tools were most likely used on-site. As predicted by Mulvaney (1962), a significant proportion of flakes and fragments was utilized as tools for a variety of functions including woodworking and bone working. Burins and many scrapers were most likely used for grooving bone as the first stage in the production of bone points.

The small size of the site (relative to extensive middens on the coastal dunes), the high proportion of utilized flakes, the remnants of worked bone and the relatively low incidence of bone use suggest that Aire Shelter 2 was not itself a base camp, but a special purpose locale where bone points were manufactured, probably in association with targeting specific resources from the adjacent lake and swamps (swan eggs and ducks). Binford's (1978) observations and analysis of activities at the Mask Site (a Nunamiut hunting stand) suggest a plausible interpretation for Aire Shelter 2 as a place where incidental craft activities (bone point manufacture) were associated with the key function of the site, which was to afford secluded and sheltered observations of prey. More permanent base camps were probably located along the coastal dunes, perhaps associated with hut-pit structures of the kind identified at Seal Point and in Tasmania (Lourandos, 1997: 214, 258).

A review of settlement models by Richards (1998) suggested alternative scenarios involving either residential moves parallel to the coast or residential moves between much further inland and coast. If Aire Shelter 2 is not a residential base, the site contents (e.g., shellfish) suggest connections with a coastal base camp. There is also support

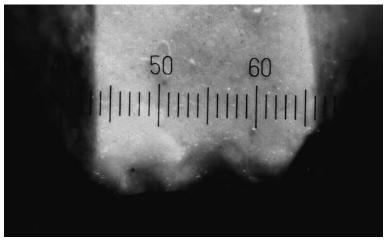


Figure 20. Jack Smith midden: usewear on the used burin edge (artefact 1010). Note the two small flake scars and the very marked edge rounding. Scale divisions are 0.1 mm.

for seasonal movements and provisioning of place (transport of flint nodules from the coast about 2 km away). Further study is required to assess whether the Aire Shelter 2 indicates an activity locale associated with higher residential mobility than in earlier phases of Victorian prehistory, as argued by Witter (Richards, 1998), or reduced residential mobility focussed on coastal or more distant inland base camps.

ACKNOWLEDGMENTS. There are many fellow students, other friends and colleagues to thank for help with field, laboratory, drawing, typing facilities (last time I used a typewriter!) and other elements of this in its thesis form: Wendy Beck, David Clarke, Peter Coutts, Denise Gaughwin, Shirley Gordon, Rudy Frank, David Frankel, Johan Kamminga, Lesley Head, Isabel McBryde, Ann McConnell, Ailsa Moot, John Mulvaney, Paul Ossa, Michael Pickering, Lee Scott-Virtue, Duncan Rolley, Stewart Simmons, Betty Snowball, Lorna Sparks, Iain Stuart, Kym Thompson, Ron Vanderwal, Gary Werren, Neville White, Dan Witter and Daniel Zobel. David Clarke (Victoria Archaeological Survey, as it then was); and Joan Dixon, Alexander Gallus, Belinda Gillies, Allan McEvey, John Seebeck and Alan West (all associated with the National Museum of Victoria, as it then was) facilitated museum access and helped check faunal identifications, tool stone geology and artefact forms. Kieran Hotchin gave permission to utilize his 1990 Ph.D. thesis (which he ought to publish himself!). Since 1980, I have often heard Val speak about her early research in the Upper Mangrove Creek. It ended up as a 1987 Ph.D. and is one of the most detailed studies of Aboriginal habitation and settlement. Her persistence over 17 years in seeing her Ph.D. through to publication in 2004 has been the inspiration for me to think about going back another ten years, 27 all up, to my M.A. (Prelim.) thesis. And thank you, Val, for advice and encouragement over the years in between! I am grateful to the editors and two anonymous referees whose comments have improved this paper considerably. I am particularly indebted to Dan Witter whose knowledge of stones, bones and human ecology originally inspired my interest in Aire Shelter 2.

References

Akerman, K., R. Fullagar, & A. van Gijn, 2002. Weapons and *wunan*: production, function and exchange of spear points from the Kimberley, northwestern Australia. *Australian Aboriginal Studies* 1: 13–42.

Attenbrow, V., 2004. What's Changing: Population Size or Land-use Patterns? The Archaeology of Upper Mangrove Creek, Sydney Basin. Canberra: Pandanus Books, Australian National University. Terra Australia 21.

Binford, L.R., 1978. Dimensional analysis of behavior and site structure: learning from an Eskimo hunting stand. *American Antiquity* 43(3): 330–361. doi:10.2307/279390

Clark, I.D., 1980. Aboriginal Languages and Clans: An Historical Atlas of Western and Central Victoria. Melbourne: Department of Geography and Environmental Sciences, Monash University. Monash Publications in Geography 37.

Clark, J.G.D., 1954. Excavations at Starr Carr: An early Mesolithic site at Seamer near Scarborough, Yorkshire. Cambridge: Cambridge University Press.

Clarke, D., 1979. An impact burin on a bondi point from Hoods Drift, South Australia. *The Artefact* 4(3–4): 68–72.

Clarkson, C., 2007. Lithics in the Land of the Lightning Brothers: The Archaeology of the Wardaman Country, Northern Territory. Canberra: Pandanus Books, Australian National University. Terra Australia 25.

Coutts, P.J.F., D. C. Witter, R.M. Cochrane, & J. Patrick, 1976. Sites of Special Scientific Interest in the Victorian Coastal Region. A report on the archaeological aspects prepared for the Town and Country Planning Board. Melbourne: Victoria Archaeological Survey.

Coutts, P.J.F., 1981a. Coastal Archaeology in Victoria Part I: the morphology of coastal archaeological sites. *Proceedings of the Royal Society of Victoria* 92: 67–80.

Coutts, P.J.F., 1981b. Coastal Archaeology in Victoria Part II: adaptation and volcanism. *Proceedings of the Royal Society of Victoria* 93: 15–22.

Coutts, P.J.F., R. Frank, & P. Hughes, 1978. Aboriginal engineers of the Western District, Victoria. Records of the Victoria Archaeological Survey 7.

Dawson, J., 1881. Australian Aborigines. Melbourne: George Robertson.

Keeley, L.H., 1980. Experimental Determination of Stone Tool Uses: A Microwear Analysis. Chicago: The University of Chicago Press.

Flenniken, J.J., & J.P. White, 1985. Australian flaked stone tools: a technological perspective. *Records of the Australian Museum* 36(3): 131–151.

doi:10.3853/j.0067-1975.36.1985.342

- Fullagar, R., 1982 What's the Use? An Analysis of Aire Shelter II, Glenaire, Victoria. M.A. (Prelim.) thesis, Division of Prehistory, La Trobe University, Melbourne.
- Fullagar, R., 1985. *Use-wear Assessment of Stone Artefacts from Lagoon 7, Jack Smith Lake, Victoria (Site number: 0321/3/021)*. Unpublished report.
- Fullagar, R., J. McDonald, J. Field, & D. Donlon, 2009. Deadly weapons: backed microliths from Narrabeen. In Archaeological science under a microscope: Studies in residue and ancient DNA analysis in honour of Thomas H. Loy, ed. M. Haslam, G. Robertson, A. Crowther, S. Nugent & L. Kirkwood, pp. 248–260. Canberra: ANU E Press. Terra Australis 30.
- Gaughwin, D., 1978. A bird in the sand: an investigation of muttonbirds other sea-birds and waterfowl in recent prehistoric south-east Australia. B.A. (Hons) thesis, Department of Prehistory and Anthropology, Australian National University, Canberra.
- Hayden, B. (ed.), 1979. *Lithic Use-Wear Analysis*. London: Academic Press.
- Head, L., & I. Stuart, 1980. Change in the Aire—Palaeoecology and Prehistory in the Aire Basin, Southwestern Victoria. Melbourne: Department of Geography and Environmental Sciences, Monash University. Monash Publications in Geography 24.
- Hiscock, P., 1993. Bondaian technology in the Hunter Valley, New South Wales. Archaeology in Oceania 28: 4–75.
- Hotchin, K., 1982. The archaeology and changing environment of Jack Smith Lake, southeastern Gippsland, Victoria. BA (Hons) thesis, Department of Prehistory and Anthropology, Australian National University, Canberra.
- Hotchin, K., 1990. Environmental and cultural change in the Gippsland Lakes Region, Victoria. Ph.D. thesis, Australian National University, Canberra.
- Hotchin, K., & P. May, 1984. An Archaeological Survey of Jack Smith Lake, South East Gippsland. A report to the Australian Heritage Commission. Melbourne: Ministry for Planning and Environment, Victoria.
- Kamminga, J., 1978. Journey into the microcosms. Ph.D. thesis, University of Sydney, Sydney.
- Kamminga, J., 1980. Analysing stone tools: review of experimental determination of stone tool use. *Science* 210: 58–59. doi:10.1126/science.210.4465.58
- Kamminga, J., 1982. Over the Edge. St Lucia (Qld): Anthropological Museum, University of Queensland. Occasional Papers in Anthropology 12.
- Keeley, L.H., 1980. Experimental Determination of Stone Tool Uses: A Microwear Analysis. Chicago: University of Chicago Press
- Lampert, R.J., 1971. *Burrill Lake and Currarong*. Canberra: Department of Prehistory, Research School of Pacific Studies, Australian National University. *Terra Australis* 1.

- Lourandos, H., 1976. Aboriginal settlement and land use in South Western Victoria: a report on current fieldwork. *The Artefact* 1 (n.s.): 174–193.
- Lourandos, H., 1980. Forces of Change: Aboriginal technology and population in south-western Victoria. Ph.D. thesis, Australian National University, Canberra.
- Lourandos, H., 1997. *Continent of Hunter-gatherers*. Cambridge: Cambridge University Press.
- McCarthy, F.D. 1976. Australian Aboriginal Stone Implements including Bone, Shell and Tooth Implements. Sydney: Australian Museum Trust. 2nd edition.
- McDonald, J., D. Donlon, J. Field, R. Fullagar, J. Brenner Coltrain, P. Mitchell, & M. Rawson, 2007. The first archaeological evidence for death by spearing in Australia. *Antiquity* 81: 877–885.
- Mulvaney, D.J., 1962. Archaeological excavations on the Aire River, Otway Peninsula, Victoria. *Proceedings of the Royal Society of Victoria* 75: 1–15.
- Mulvaney, D.J., 1982. The Aboriginal heritage. In *The Heritage of Australia: The Illustrated Register of the National Estate*, ed. Australian Heritage Commission, pp. 50–67. South Melbourne: Macmillan and Australian National Heritage.
- Odell, G.H., 1977. The application of microwear analysis to the lithic component of an entire prehistoric settlement: methods, problems and functional reconstructions. Ph.D. thesis, Harvard University, Cambridge (Mass.).
- Parry, W.J., & R.L. Kelly, 1987. Expedient core technology and sedentism. In *The Organisation of Core Technology*, ed. J.K. Johnson & C.A. Morrow, pp 285–304. Boulder: Westview Press.
- Richards, T., 1998. A Predictive Model of Aboriginal Archaeological Site Distribution in the Otway Range. Melbourne: Aboriginal Affairs Victoria. Occasional Report 49.
- Robertson, G., V. Attenbrow, & P. Hiscock, 2009. Multiple uses for Australian backed artefacts. *Antiquity* 83: 296–308.
- Spencer, B., 1918. Kitchen middens and native ovens. *Victorian Naturalist* 35: 113–118.
- Smyth, R.B., 1878. The Aborigines of Victoria with Notes Relating to the Habits of the Natives of Other Parts of Australia and Tasmania. Melbourne: Government Printer.
- Stafford, B.D., 1977. Burin manufacture and utilisation: an experimental study. *Journal of Field Archaeology* 4: 235–246. doi:10.2307/529649
- Webb, C., 1987. Use-wear on bone tools: an experimental program and three case studies from south-east Australia. B.A. (Hons) thesis, Department of Prehistory, La Trobe University, Melbourne.

t coloure	
ligh	
LF	
nge termination scars;	
<i>h</i> , hi	
rk coloured flint; f , feather termination scars; h	
², da	
DF	
Appendix 1. Aire Shelter 2, Layer 2. Utilized stone artefacts. b , bending scars; c , cleft; L	fint M tool identified by Mulyoner. O moster a star termination come

				_			
comments	dense material dense material dense material	dense material medium material medium material		yielding material			medium material
notch retouch	>	\prec				7 7	
° səərgəb əñiəəqs	75 75 65	65 75 60	05 04 2	76 50 60	33 50 50 76	63 65 65 80	88 88 88 88 88 88 88 88 88 88 88 88 88
° əlgane ənalq əniqs	10 75 50	50 4 40 40	50 6 53	01 09 09	33 50 50 76	63 50 95 65 80	20 20 30 40 40 40 40
extent	22 15 12	35 10	~ ~ <u>C</u>	2 3 3 4 5 7 5 7 5 7 5 7 5 7 5 7 5 7 5 7 5 7 5	4 4 5 0 8	16 38 27 20 17	14 10 10 118 18 20 20 4
residues	≻zz	ZZZ	ZZZ	ZZZ	zzzzz	zzzzz	zzzzzzz
gnibnuor	>>>	> >> >	z >> >	< > > >	z >> z >	*******	Z > > > > > > > > > > > > > > > > > > >
hsiloq	>>>	×	zz>	< < < <	z > z z z	z > z > > ;	Z Z X X X X X X
snoitsints	≻zz	zzz	ZZZ	ZZZ	zzzzz	ZZZZZ	zzzzzzz
fractures	b,s ;s b,s	n b,s	S S S	b,s h,s,h	;,b ,s,h ,s ,s	5;5 b,8 5;7 1;1 1;1 1;2	3,4 B,4,8 3,4,8 4,5,8,4 5,5,8,4 5,5,8,4 5,5,8,4 8,5,8,4 8,5,8,4 8,5,8,4 8,8,8,8,8,8,8,8,8,8,8,8,8,8,8,8,8,8
	, t, t,	f,		f, f,	4,4,4 4 4 4 4 4 4 4 4 4 4 4 4 4 4 4 4 4	, - 4, - 4 - 1	4 d d d d d d d d d d d d d d d d d d d
əsn Jo əpom	scraper scraper scraper	scraper scraper scraper	scraper awl	scraper scraper uncertain	cutting graver scraper scraper	scraper scraper scraper scraper uncertain	uncertain uncertain cutting scraper uncertain scraper graver
tool edge number	- 0 m	4 v o	/ 8 6	10 11 21	13 14 15 17 17 17 17 17 17 17 17 17 17 17 17 17	52 27 20 23	23 24 25 30 30
manufacture damage				* *	> >	× × × ;	× × × ×
platform angle °	80 65 na	na	128 na	74 57 na	62 na na 1110	na 105 115 na	120 100 na na
platform thickness mm	5 7 na	na	% una	2 6 na	6 na 10	4.5 7 5 na	3 na na
g thgisw	7 8.3 10.4	5.6	12.5	2.1	6.2 4.7 1.9	8 7.3 5.3 5.3 5.3 5.3 5.3 5.3 5.3 5.3 5.3 5	8.4 1.3 9 6.9 2.3
thickness mm	6 11 10	∞			5 16 8	110	8 8 8 11 7
mm dibiw	21 22 29	18	9 9 77	P 27 29	24 11 12 12	24 19 25 17	23 25 25 14
നന്ന വാളവാ	26 38 38	38	33	3848	33 38 34 34	33 33 26	34 33 33 26
fragment	zz>	>	z >> >	zz>	$z \rightarrow z >$	ZZZ>	z z >>>
əguid	z×z	Z	> Z Z	z > z > z	z zzz	ZZZZ	z > zzz
platform	>> z	Z	> Z Z	$z \prec \prec z$	> Z > Z	z > z	> > ZZZ
qլnq	>> z	Z	> z z	$z \leftrightarrow z$	> Z > Z	; >>>z;	> > ZZZ
inclusions	> z >	>	> z z	$z \times z$	> Z>>		× × × ×
		_	10 C C	0250	5 0 0 5	9880	$\begin{bmatrix} & & & & & & & & & & & & & & & & & & &$
cortex %	33 33	0	4, O V	, (4 (4 -	- (1	- 4141 -	
type cortex %	LF 3(DF 3(DF 5(LF 22 ;			
	inclusions bulb platform hinge fragment length mm width mm thickness mm platform thickness mm platform angle ° manufacture damage tool edge number mode of use tresidues residues extent residues spine plane angle ° spine plane angle ° spine plane angle ° spine plane angle °	inclusions Y Y Y N N S6 21 6 7 8 8 12 10 10.4 na na scraper f,b,s N N Y Y Y N N S Scraper f,b,s N N N S S S S S S S S S S S S S S S S	inclusions bulb platform hinge Y Y N N N S6 21 6 7 880 1 residues Tractures manufacture damage platform thickness mm platform angle ° manufacture damage platform thickness mm platform thickness mm residues straight g manufacture damage platform thickness mm platform angle ° manufacture damage platform thickness mm platform angle ° platform thickness mm residues straper f,b,s Y Y Y Y Y Y Y Y Y Y Y Y Y Y Y Y Y Y Y	inclusions Variations Variations	Y Y Y N N Y Y Y N N N Y Y Y N N N N Y Y N	Y Y N N N N N N N N	Inclusions No. No.

Layer 2. Utilized stone artefacts. b , bending scars; c , cleft; DF , dark coloured flint; f , feather termination scars; h , hinge termination scars; LF , Mulvaney; Q , quartz; s , step termination scars.	comments						phytolith polish				not use fractures									used on cortex		worn out graver	0	-	dense wood scraper
; <i>h</i> , hir			wedge	• .	burin		phytol				not us							wedge	-	used c	Dullill	Worn		-	dense
scars	notch retouch										Τ		,	X						>	-				
ıtion	° səərgəb əfiəəqs	70	70	75	5 5	50	20	5,0	30	9	40	33	50	08	70	70	70	9	9	ς ς S	35	55	9	2	2
ermina	° əlgns ənaqə əniqs	40	35	15	9 9	3 4	50	5 5	3 8	3 9	40	33	20	3 6	20	20	70	9	9	S S	3,5	55	40	9,5	2
her to	extent	16	21 30	10	n v	21	Z2	20) v	38	25	32	<u>, </u>	<u> </u>	77	2	46	30	<u>×</u> =	<u>×</u> -	t <u>r</u>	25	25	50	6
f, feat	residues	zz	zz	Z	z z	Z	Z	z z	: Z	ZZ	Z	Z;	Z;	Z	zz	\prec	Z	Z;	Z	Z	Z Z	Z	Z	> 2	Z
flint;	rounding	> z	> >	> ;	> >	, >	X	> >	- >	- >	X	> ;	Z;	> >	- X	X	X	> ;	> 2	z >	- >	· >	Y	>	\mathbf{x}
ured	hsiloq	z>	> z	z	z z	X >	7	> >	- >	<u> </u>	Χ	X ;	> ;	> >	- X	Χ	\prec	> ;	>	z >	- >	· >	Y	Z	\mathbf{x}
colo	snoitairts	zz	zz	Z	z z	z	Z	z z	: Z	z	Z	Z;	Z;	z z	zz	Z	Z	Z;	Z Z	Z	zz	Z	Z	z	z
DF, dark	fractures	b,f b	$^{ m b,f,s}_{ m f.b.s.h}$	s,h,f	6,s h h s	b,f	b,h,f	b,ť,s ь h f	о,п,г Ь f h	s,f,h	s,b	b,h,f	Ч,	s,h f	s r	b,h,s	h,s	h,s	t,s	n,s	v, v	b.h.s.f	b,h,8,f	$^{\mathrm{b,f,s}}$	r,s
cars; c, cleft;	esu Jo epom	uncertain uncertain	cutting bipolar	bipolar	graver	drill	scraper	uncertain	scraper	adze	haft	uncertain	uncertain	graver	graver	uncertain	scraper	bipolar	bipolar	scraper	glavei	uncertain	uncertain	uncertain	scraper
ing so	tool edge number	31	33 34	35	36	38	39	40	1.4	43	4	45	94 !	/ / 5	64 64	20	51	52	53	40 4 4	56 56	57	58	59	2
s. b , bending scrimination scars.	egamab eturedamage	\ \	> >	;	X	Y		>		Y		;	>				\prec	X						,	\prec
cts. b,	platform angle °	92	na 110		110	115	,	118		110		na	na	na	na		105	110		\$	z I	100		na	na
artefact step ter	platform thickness mm	7	na 3		\sim	\mathcal{S}	1	ς.		_		na	na	na	na		7	7		9	п П	9		na	na
Appendix 1 [continued]. Aire Shelter 2, Layer 2. Utilized stone light coloured flint; M , tool identified by Mulvaney; Q , quartz; s ,	weight g	9	7.7 7.8	• (N	1.9	!	1.7		2.6		5.5	4.1	8.9	2.3		13	13.5		Ċ	7:7	3.4		1:5	7.7
lized ?, qua	thickness mm	∞	∞ /	\	9	5	,	9		9		9	6 ;	13	5		13	13		V	2	7		ς;	=
2. Uti] ney; Ω	mm dbiw	27	17		51	16	!	15		20		53	16	28	13		9	33		-	<u>†</u>	20		5 5	7.
ayer (Iulva	րշուցքի որո	27	3,73		22	25	;	22		17		23	37	52	27		27	33		5	31	27		23	57
r 2, L by M	fragment	z	> Z	;	Z	Z	,	Z		Z		> ;	> ;	X	Υ		Z	Z		7	Z	Z		>	×
Appendix 1 [continued]. Aire Shelter 2, light coloured flint; <i>M</i> , tool identified by	əguid	z	zz	;	Z	Z		Z		Z		Z;	Z;	Z	Z		Z	Z		>	-	>		Z	Z
Aire S	platform	7	z >	;	X	X	;	\times		Y		Z;	Z ;	Z	Z		X	Χ		7	ζ,	>		z	z
red] И, toc	qլnq	×	z >	;	>	X	;	>		Υ		Z;	Z;	Z	Z		\prec	X		Z	Z	>		Z	z
ontinı Tint; /	inclusions	7	z >	;	>	X	;	>		Y		Z;	> ;	X	Y		\succ	Χ		>	-	>		>	٦
x 1 [c ured 1	cortex %	5	0 %		15	2	1	S		5		50	0 ;	20	15		40	25		<)	5		10	
endi t colo	ıype	DF	出出	ļ	Ę.	DF		DF		DF		DF	H	L.	LF		Ľ	LF		ב	Ľ	DF		DF	구
Apr ligh	artefact number	28	33		34	35	,	36		37		38	39	40	4		42	4		ų	5	46		47	8

Appendix 1 [continued]	[contir	.⊟⊺	ned]	. 2	Z	>	26	7	۷	0 0	5	2 6		15	uncertain	٥	z	>	Z	Z	7	02	02	nhytolith nolish
N N N	N N N	Z Z	Z			-	07	10	0	6.7	Пä	n E		62	uncertain graver	»Z	zz	-Z	z >	zz	<u> </u>	6 4	€ 4	pnytontu ponsn
Y Y Y N	Y Y Y N	Υ	Z		Z	_	20	15	4	1.2	S	125		63	uncertain	, 4	Z	Z	Χ	z	16	10	10	
30 Y Y Y N	Y Y Y N	X	Z		Z		36	24	12	8.8	9	125		4	scraper	f,h,s	ZZ	Z	> >	> 2	51	9	75	Y
5 Y N N Y	Z	z	Z		X		32	32	X	41	15.7	na	Z	G 99	Scraper	b,s	ZZ	z >	- >	zz	₅	80	80	
														29	scraper	b,h,s	Z	Υ	Y	Z	47	65	65	Y
0 Y Y Y N	Y Y N	Y Y N	Z		Z		32	23	12	7.8	6	130		89	scraper	b,h,f,s	Τ	X	Υ	Χ	45	20	70	Y
N N N	z z	z z	Z		Χ		76	19	2	\mathcal{S}	na	na		69	cutting	p,s	Z	Z	X	Z	23	20	20	
														70	graver	s	Z	Z	Χ	Z	10	15	75	
40 Y N N Y	N N N	z z	Z		Τ		46	37	17	28.1	na	na	Χ	71	graver	$^{ m h,f,s}$	Z	>	Χ	Z	24	80	80	Y burin
Y Y Y N	Y Y Y N	Z X	Z		Z		23	40	13	11.1	12	120	Τ	72	graver	Z	Z	Χ	Χ	Z	4	80	80	
														73	graver	Z	Z	Y	Τ	Z	4	80	80	
														74	graver	Z	Z	×	Χ	Z	4	80	80	
														75	graver	Z	Z	Χ	Χ	Z		80	80	
														92	scraper	s,h,f	Z	Υ	Υ	Z	20	80	80	
														77	scraper	s,h,f	Z	Υ	Υ	Z	35	80	80	
50 Y Y Y N N	Y Y Y N	Υ	Z		Z		26	30	16	9.5	11	115	Z	78	scraper	b,s	Z	Υ	Τ	Υ	38	70	70	
														79	graver	Z	Z	Υ	Y	Z	4	70	70	Y
														80	graver	Z	Z	Υ	Υ	Z	4	70	70	Y
40 Y Y Y Y N	Y Y Y	Y Y Y	Y		Z		34	36	∞	8.3	∞	112	Z	81	scraper	f,b,s	Z	X	Χ	Z	56	35	35	
Y N N	Y N N	Z Z	Z		Τ		40	35	16	13	na	na	Z	82	graver	Z	Z	Τ	Τ	Z	9	47	47	Y
														83	graver	s	Z	Τ	X	Z	∞	9	09	Y
														84	graver	f,s	Z	Τ	Χ	Z	∞	9	09	Y
V N N V Y	Z Z Z	z z	Z		Y		36	32	18	4.5	na	na	\prec	82	graver	J	Z	Y	Τ	Z	∞	70	70	Y
														98	graver	þ,f	Z	Y	Υ	Z	16	80	80	Y
10 Y Y. Y Y N	Y Y. Y	Y	Χ		Z		30	30	11	8.6		115	Χ	87	scraper	b,s	Z	Y	Y	Z	36	30	80	
X N N	X N N	z z	Z		Χ		38	76	17	12.6	na	na	X	88	scraper	f,h	Z	Τ	Z	Z	21	80	80	
														86	graver	h,f	Z	X	×	Z	9	8	9	\mathbf{A}
5 Y Y Y N	Y Y Y	Y	Y		Z		23	56	7	3.8	9	110	Χ	90	uncertain	$^{ m f,}$	Z	Τ	Χ	Z	21	35	70	
Y Y Y N	Y Y Y N	Υ	Z		Z		27	20	9	2.8	7	95	Χ	91	uncertain	S	Z	Y	Χ	Z	70	30	30	
z z z	z z z	z z	Z		Χ		26	17	S	2.4	na	na	\prec	92	uncertain	p,s	Z	Y	Τ	Z	21	70	70	
X X X	X X X	X	Z		Z		30	30	∞	5.5	9	106	\times	93	uncertain	þ	Z	Τ	Χ	Z	21	45	45	
N Y Y Y	N Y Y Y	Y	Y		Z		30	31	6	10.4	_	120	X	94	graver	p,s	Z	Τ	Χ	X	2	10	70	
Y N N N	Y N N N	z z	Z		Τ		31	26	11	6.9	na	na	Z	95	graver	S	Z	Τ	Τ	Z	2	30	30	Y
														96	graver	p,s	Z	Y	Y	Z	9	20	20	Y
														24	graver	S	Z	Y	Υ	Z	4	20	20	Y
														86	adze	s,h	Z	Τ	Τ	Z	22	50	50	heavy damage
Y Y Y N	Y Y Y N	X	Z		Z		20	15	4	_	7	100	Τ	66	uncertain	p,s	Z	Τ	Τ	Z	21	10	6	
X X X	X X X	z z	Z		Τ		33	25	11	7	na	na	Z	100	uncertain	f,s,h	Z	Τ	Τ	Z	32	25	25	
X X X X O	Z ;	z; z;	Z;		> ;		22	13	∞ ·	15	na	na	> ;	101	uncertain	h,s	Z;	> ;	> ;	Z;	10	25	8	,
YYN	YYN	Y N	Z		Z		7.	16	4	1.2	7	90	X	107	uncertaın	p,s	Z	Y	X	X	31	10	90	possibly worn graver
					1	ĺ																		

LF,																									
b, bending scars; c , cleft; DF , dark coloured flint; f , feather termination scars; h , hinge termination scars; LF , innation scars.			hertzian cones, wedge	hertzian cones, wedge hertzian cones, wedge)				l edge	,	residue		olish					ırin							
s; h, hinge te	comments		hertzian co	hertzian co hertzian co		orito c	parma		broken tool edge		burin, bone residue		phytolith polish					possible burin							
scars	notch retouch	7		> >	;	> >	H																		
ation	° səərgəb əfiəəqs	06	90	65	50	80	20	10	20	52	8 4	f 9	9	9	75	20	g <u>c</u>	2	40	70	30	70	70	9	9
ermin	° slgne plane angle	8 9	30 45	9 2	50	30	30	10	20	52	8 4	92	09	10	75	50	200	2	10	10	30	30	20	40	09
her te	extent	22 9	22 16	∠ 4	37	∞ <	4 ∞	15	14	15	ς ς	¹ 2	24	18	7	, 50 20	ν <u>4</u>	4	18	14	9	27	13	4 ;	17
f, feat	residues	zz	zz	zz	Z;	ZZ	zz	Z	Z	Z	> 2	ZZ	Z	Z	Z	Z	zz	Z	Z	Τ	Z	Z	Z	Z	z
flint; J	gnibnuor	* *	> >	z >	> ;	> 2	z >-	\prec	Z	Χ	> >	- >	X	\prec	Τ	>	> >	, >	\times	Τ	\prec	Χ	Τ	> :	\times
nred	holish	z >	z >	> >	Z	>> >	- >	Z	Z	Y	> >	-Z	Υ	Z	Z	Z;	>	Z	Y	X	Χ	Χ	Z	Υ :	\times
colo	anoitairta	zz	ZZ	zz	Z	ZZ	zz	Z	Z	Z	> 2	ZZ	>	Z	Z	Z	z z	Z	Z	Z	Z	Z	Z	Z	z
, DF , dark	fractures	s,h,t,s	s,f s	b,s	b,s	h,s,h	s b,f,s	þ	f,b,s	b,h,f	s,f	b.h.s	b,h,f	b,s	p,s	$^{ m s,f,b}$	م ح	ч	b,s,h	S	b,s,h	p,s		p,s	p,s
.cars; c, cleft; s.	əsn 10 əpom	scraper uncertain	uncertain bipolar	graver graver	scraper	graver	graver uncertain	uncertain	scraper	uncertain	graver	uncertain	scraper	scraper	scraper	scraper	graver	uncertain	scraper	scraper	graver	scraper	uncertain	uncertain	scraper
ding s scar	tool edge number	103 104	105	107	109	110	1112	113	114	115	116	118	119	120	121	122	123	125	126	127	128	129	130	131	132
, beng	manufacture damage	Y	X		Y	7	Z	Τ	Z	Χ	>	- ×	Υ	Χ	Χ		>	· >-				Z	Z	Z	
	platform angle °	120	na		na	120	170	Z	na	na	120	na na	112	120	na		100	105				na	na	na	
artefa step 1	platform thickness mm	9	na		na	v	o	Z	na	na	_	na n	S	9	na		C	1 W				na	na	na	
tone rtz; s,	g Mgisw	3.2	7.2		10.2	_	<u>+</u>	1.5	1:1	3.8	7	1.2	12.1	3.8	2		٨	5.4				1.7	2.4	2.4	
ized s , qua	thickness mm	9	10		6	v	C	10	2	∞		2 %					۲,	4				9	7	∞	
Util iey; <u>C</u>	шш цъјм	23	28		32	10	5	14	12	21	00	16	41	30	15		77	28 28				15	15	15	
ayer 2 Iulvar	յերջեր ուու	23	28		43	7	10	25	20	25	3.0	20	32	23	30		17	21				21	56	25	
r 2, L. by M	fragment	z	\prec		Y	Z	Z	Z	\prec	Χ	Z	zz	Z	Z	Y		Z	Z				Χ	Χ	Χ	
helte tified	əgnih	Y	Z		Z	>	-	Y	Z	Z	Z	zz	Υ	Z	Z		Z	Z				Z	Z	Z	
Aire S I iden	platform	Y	Z		Z	>	-	Z	Z	Z	>	-Z	Υ	Τ	Z		>	· >				Z	Z	Z	
ed]. / 1, too	qլnq	Y	Z		Z	>	-	Z	Z	Χ	>	-Z	>	\prec	Z		>	· >-				Z	Z	Z	
ontinu lint; A	inclusions	Y	Y		Χ	7	Z	\prec	Τ	Z	>	- >	>	\prec	Τ		>	· >-				Τ	Τ	>	
Appendix 1 [continued]. Aire Shelter 2, Layer 2. Utilized stone artefacts. light coloured flint; M , tool identified by Mulvaney; Q , quartz; s , step term	соцех %	0	15		50	<u> </u>)	10	20	20	0		15	10	2		1	20				0	20	S	
endix colou	type	LF	DF		DF	Ĺ	i i			DF	ī	L L	DF	DF	LF		Ī	DF DF				LF	DF	LF	
App light	artefact number	92	78		[6/	0			84		98	8	6	91	92			5 4							

					yielding material		M possible graver		possible resin	o.	o.			possible graver	possible graver			possible adze			possible graver	а									red/yellow ochre	ing			a	ing	
					yieldi	Σ	M po	Σ	possil	wedg	wedge			possil	possi			possi			possi	patina									red/y	crushing			patina	crushing	
			Τ		\succ	\prec		Χ			Χ			\prec														> ;	X	\prec		Τ	Χ		Χ		\times
	70	40	70	70	70	70	4	80		70	40	70	70	20	70	10	70	70	30	62	09	09	100	80	40	72	70	70	80	9	9	70	80	10	65	9	70
	15	40	70	70	20	20	40	80		20	40	30	20	40	20	10	20	45	30	62	20	20	100	80	20	72	70	9	9	06	9	25	70	10	65	10	50
	11	21	30	56	32	30	4	20	12	21	51	9	∞	∞	23	10	12	12	4	14	7	23	∞	12	∞	12	18	∞ ;	10	10	114	6	101	∞	88	9	8
	Z	Z	Z	Z	Z	Z	Z	Z	Τ	Z	Z	Z	Z	Z	Z	Z	Z	Z	Z	Z	Z	Z	Z	Z	Z	Z	Z	Z;	Z	Z	\succ	Z	Z	Z	Z	Z	z
	Υ	Τ	Τ	Τ	Τ	Τ	Τ	Τ	Τ	Z	Z	Τ	Τ	Τ	Τ	Τ	Τ	Τ	Τ	Τ	Τ	Τ	Τ	Τ	Τ	X	Τ	>	X	Τ	X	X	Τ	Τ	Τ	>	X
	Υ	Τ	Τ	Z	Τ	Τ	Τ	Τ	Τ	Τ	Z	Z	Z	Z	Z	Z	Τ	Z	Z	Z	Z	Z	Χ	Χ	Χ	Τ	X	> ;	X	>	\prec	Z	Z	Z	Z	>	X
	Z	Z	Z	Z	Z	Z	Z	Z	Z	Z	Z	Z	Z	Z	Z	Z	Z	Z	Z	Z	Z	Z	Z	Z	Z	Z	Z	Z;	Z	Z	Z	Z	Τ	Z	Z	Z	z
	b,s	þ	h,s,f,b	p,s	þ,f	p,s		b,h.s	s,b	$_{\rm b,s,c}$	$_{\rm b,s,c}$		I	þ	p,s	þ	p,s	f,s,h,c	f,b	f,h,s	þ	p,s	S	s,b	p,c	f,h,b,s	$^{\mathrm{b,s,h}}$	р,s	o,s	f,c	s,f,h,b	S	s,c	þ	s,c	h,s	s,b
	uncertain	uncertain	scraper	scraper	scraper	scraper	uncertain	scraper	scraper	scraper	scraper	graver	graver	uncertain	uncertain	uncertain	graver	scraper	drill	scraper	uncertain	uncertain	uncertain	uncertain	uncertain	scraper	scraper	uncertain	graver	graver	scraper	graver	adze	uncertain	adze	drill	graver
	133	134	135	136	137	138	139	140	141	142	143	144	145	146	147	148	149	150	151	152	153	154	155	156	157	158	159	160	191	162	163	164	165	166	167	168	169
	Z	X	Χ	Χ	Τ	Τ		Τ	Z					Τ	Τ	Y		Y	Y		Y	Z	Τ		Y	Z	Τ	÷	X		X	Y	Y	Z	Y	Τ	Y
	na	115	125	127	105	120		115	na	na				125	100	105		na	100		na	na	na		110	na	na		na		na	na	na	na	na	115	120
	na	2	7	13	7	4		_	na	na				∞	4	4		na	4		na	na	na		9	na	na		na		na	na	na	na	na	33	20
	_	2.1	5.7	9.3	4.5	15.7		3.5	1:1	9.1				2.5	8.6	2.5		6.7	2.5		_	0.5	7		2.3	0.7	15.5	,	14.3		44.2	25.7	12.8	1.4	11.3	3.3	34.3
	9	∞	11	11	∞	12		9	9	11				9	∞	S		11	7		9	S	2		S	4	16	ļ	15		18	31	15	4	12	2	27
	6	18	22	34	20	37		17	6	56				21	30	75		32	12		∞	∞	13		15	1	32	ç	30		52	20	25	13	23	33	42
	20	21	30	20	27	35		30	18	35				19	32	75		27	75		21	20	74		56	15	40	1	3/		22	36	37	25	38	20	23
	Z	Z	Z	Z	Z	Z		Z	×	Z				Z	Z	Z		Χ	Z		Χ	Χ	Χ		Z	Χ	X	,	X		>	Χ	Χ	Χ	Χ	Z	z
	Χ	Z	Χ	Χ	\prec	Z		Z	Z	Χ				Z	Z	Z		Z	Z		Z	Z	Z		Χ	Z	Z	;	Z		Z	Z	Z	Z	Z	>	z
	Z	Χ	Χ	Χ	\prec	Χ		Χ	Z	Z				Χ	Χ	\prec		Z	Χ		Z	Z	Z		Χ	Z	Z	;	Z		Z	Z	Z	Z	Z	Τ	Y
ned].	Z	Τ	Τ	Τ	Χ	Τ		Τ	Z	Z				Τ	Τ	Χ		Z	Χ		Z	Z	Z		Χ	Z	Z	;	Z		Z	Z	Z	Z	Z	>	\prec
ontin	Υ	Τ	Τ	Τ	Τ	Τ		Z	Z	Τ				Τ	Τ	Τ		Z	Z		Τ	Z	Τ		Τ	X	Τ	,	X		X	Z	Τ	Z	Τ	\prec	\forall
x 1 [c	S	40	0	20	0	2		2	0	20				0	0	0		0	0		0	0	0		2	0	40	ι	n		0	9	2	0	0	0	5
Appendix 1 [continued]	DF	LF	DF	LF	DF	ΓŁ		LF	LF	DF				LF	LF	LF		LF	ΓF		LF	LF	LF		LF				Ţ		LF	0	DF	DF	LF	LF	DF
App	100	101	102	103	104	105		106	107	109				110	112	114		119	122		123	124	125		126	127	128	,	129		130	131	132	133	134	135	136